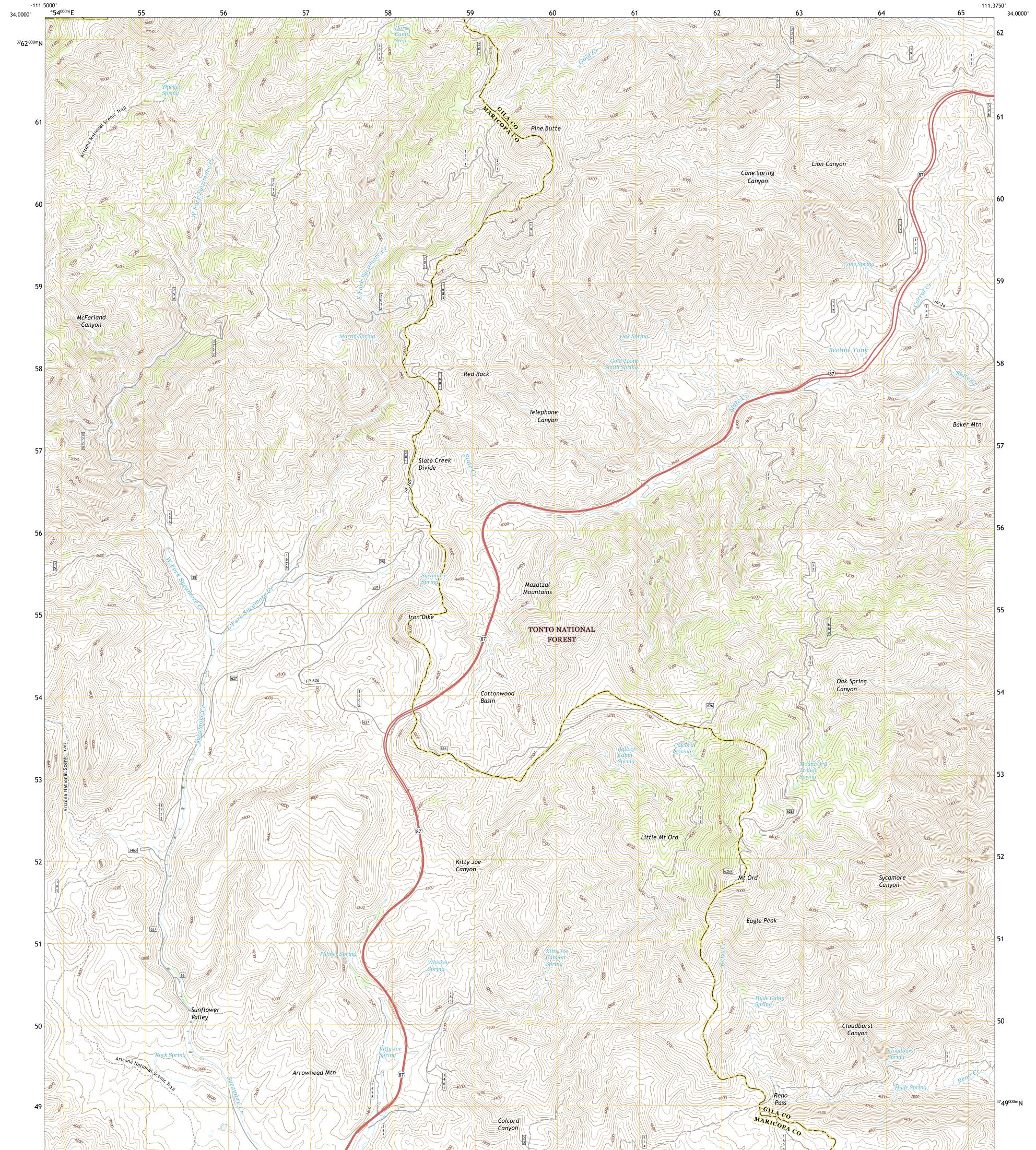


## U.S. DEPARTMENT OF THE INTERIOR U.S. GEOLOGICAL SURVEY



USSEST SEPARCE USSEST

RENO PASS QUADRANGLE ARIZONA 7.5-MINUTE SERIES




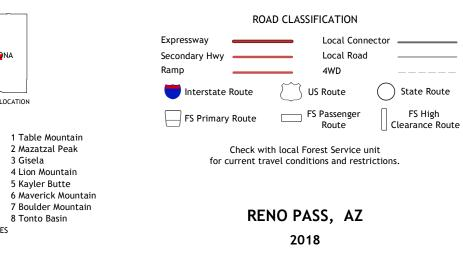


**Produced by the United States Geological Survey** North American Datum of 1983 (NAD83) World Geodetic System of 1984 (WGS84). Projection and 1 000-meter grid:Universal Transverse Mercator, Zone 12S This map is not a legal document. Boundaries may be generalized for this map scale. Private lands within government reservations may not be shown. Obtain permission before entering private lands.

```
Imagery......NAIP, May 2015 - August 2015
Roads.....U.S. Census Bureau, 2014 - 2018
Roads within US Forest Service Lands.......FSTopo Data
with limited Forest Service updates, 2014 - 2018
Names......GNIS, 1980 - 2011
Hydrography.....National Hydrography Dataset, 2005 - 2017
Contours.....Nultiple sources; see metadata file 2015
Public Land Survey System......BLM, 2017
Wetlands......RWS National Wetlands Inventory Not Available
```

0°15′ 4 MILS





3 Gisela

## NSN. 7 6 4 3 0 1 6 3 5 4 9 4 5 NGA REF NO. US GS X 2 4 K 3 7 6 2 2