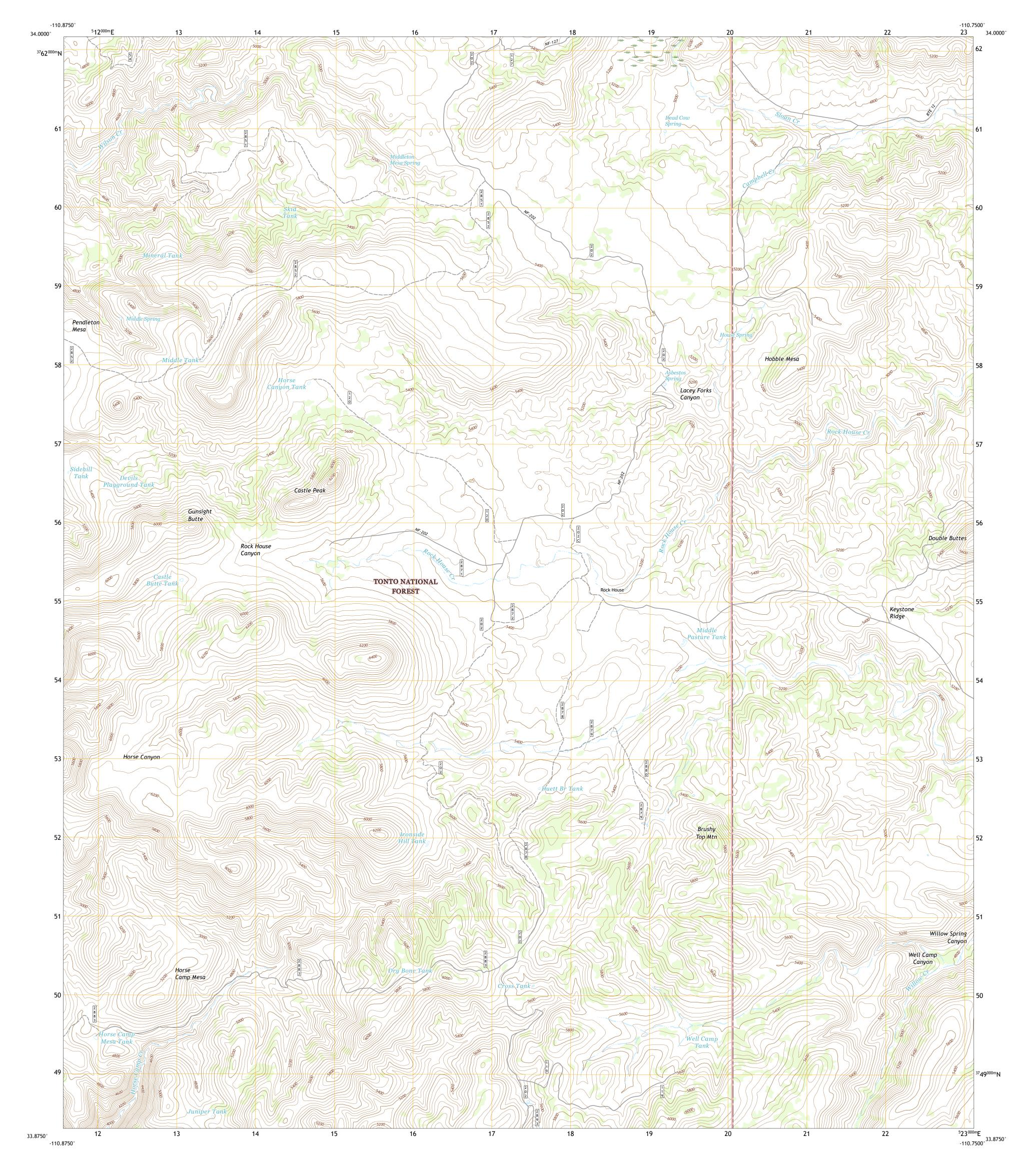


U.S. DEPARTMENT OF THE INTERIOR U.S. GEOLOGICAL SURVEY



USEST SEPARCE USEST SEPARCE

ROCK HOUSE QUADRANGLE ARIZONA - GILA COUNTY 7.5-MINUTE SERIES

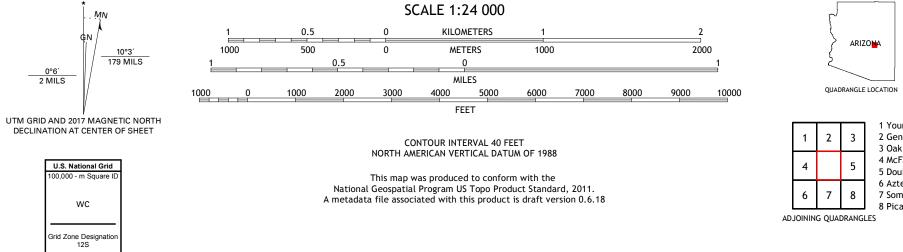


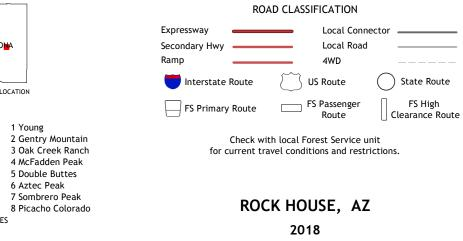
Produced by the United States Geological Survey North American Datum of 1983 (NAD83) World Geodetic System of 1984 (WGS84). Projection and 1 000-meter grid:Universal Transverse Mercator, Zone 12S This map is not a legal document. Boundaries may be generalized for this map scale. Private lands within government reservations may not be shown. Obtain permission before entering private lands.

ΜN

WC

_____0°6′ _____2 MILS





ARIZO<mark>N</mark>A

3

5

8

6 Aztec Peak