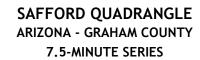
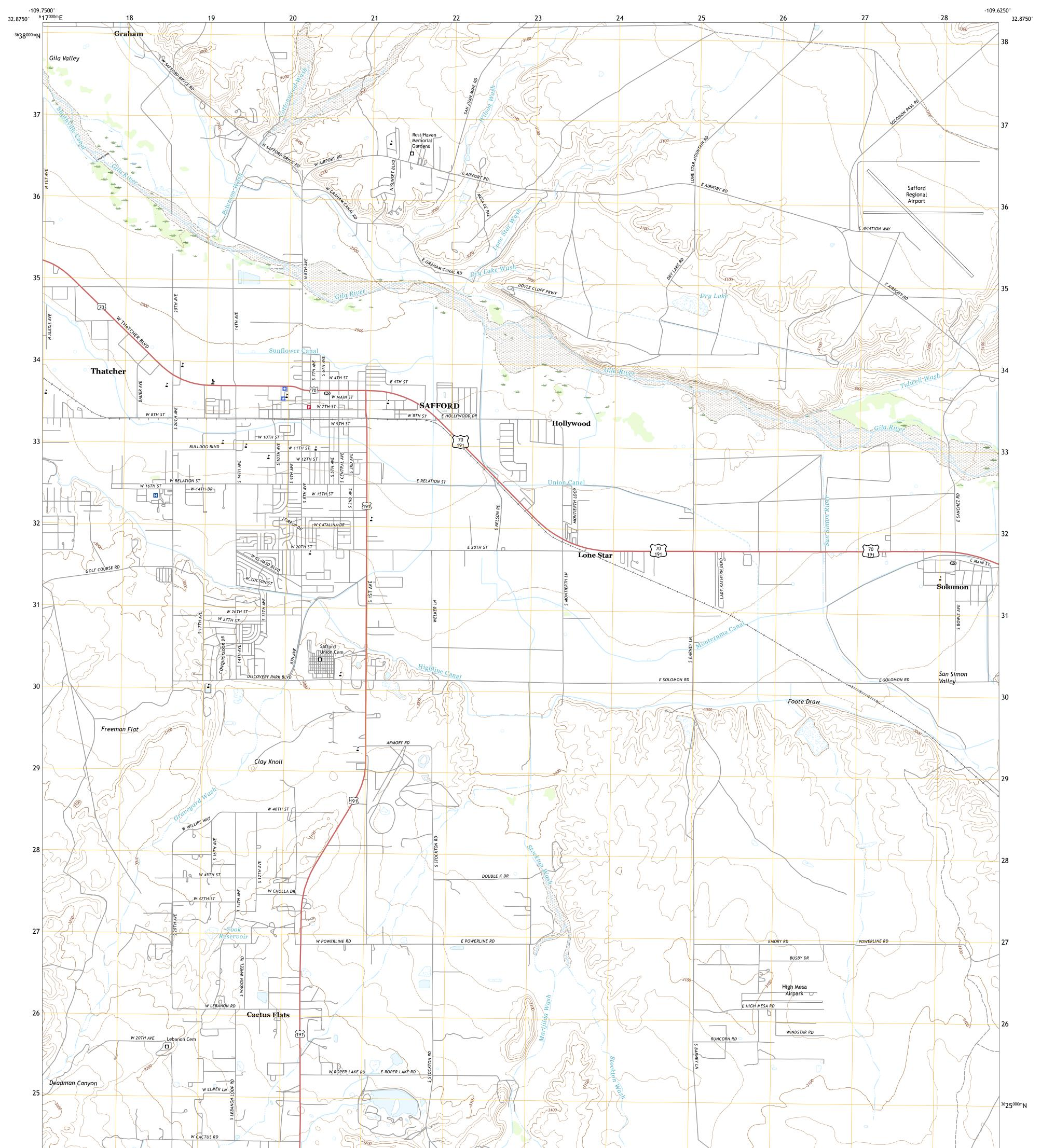


U.S. DEPARTMENT OF THE INTERIOR U.S. GEOLOGICAL SURVEY



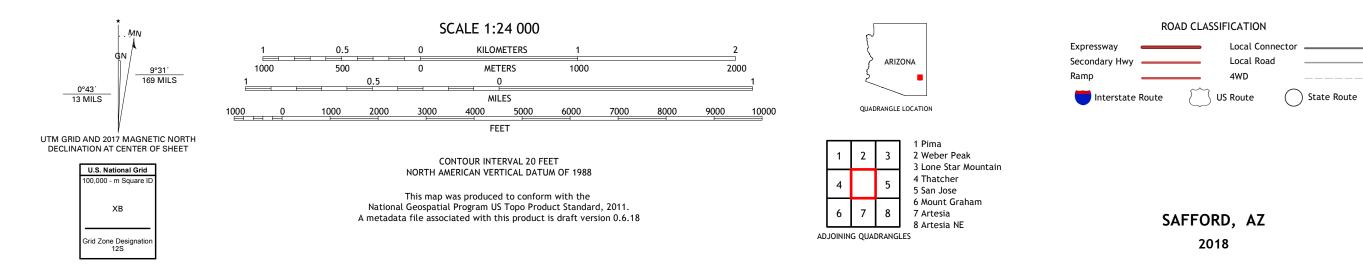






Produced by the United States Geological Survey North American Datum of 1983 (NAD83) World Geodetic System of 1984 (WGS84). Projection and 1 000-meter grid:Universal Transverse Mercator, Zone 125 This map is not a legal document. Boundaries may be generalized for this map scale. Private lands within government reservations may not be shown. Obtain permission before entering private lands.

ImageryNAIP, June 2015 - August 2015RoadsU.S. Census Bureau, 2018NamesGNIS, 1980 - 2018HydrographyNational Hydrography Dataset, 2004 - 2017ContoursNational Elevation Dataset, 2018BoundariesMultiple sources; see metadata file 2016 - 2017Public Land Survey SystemBLM, 2017WetlandsInventory 2005



NSN. 7 6 4 3 0 1 6 3 5 4 9 9 4 NGA REF NO. US GS X 2 4 K 3 9 1 6 3