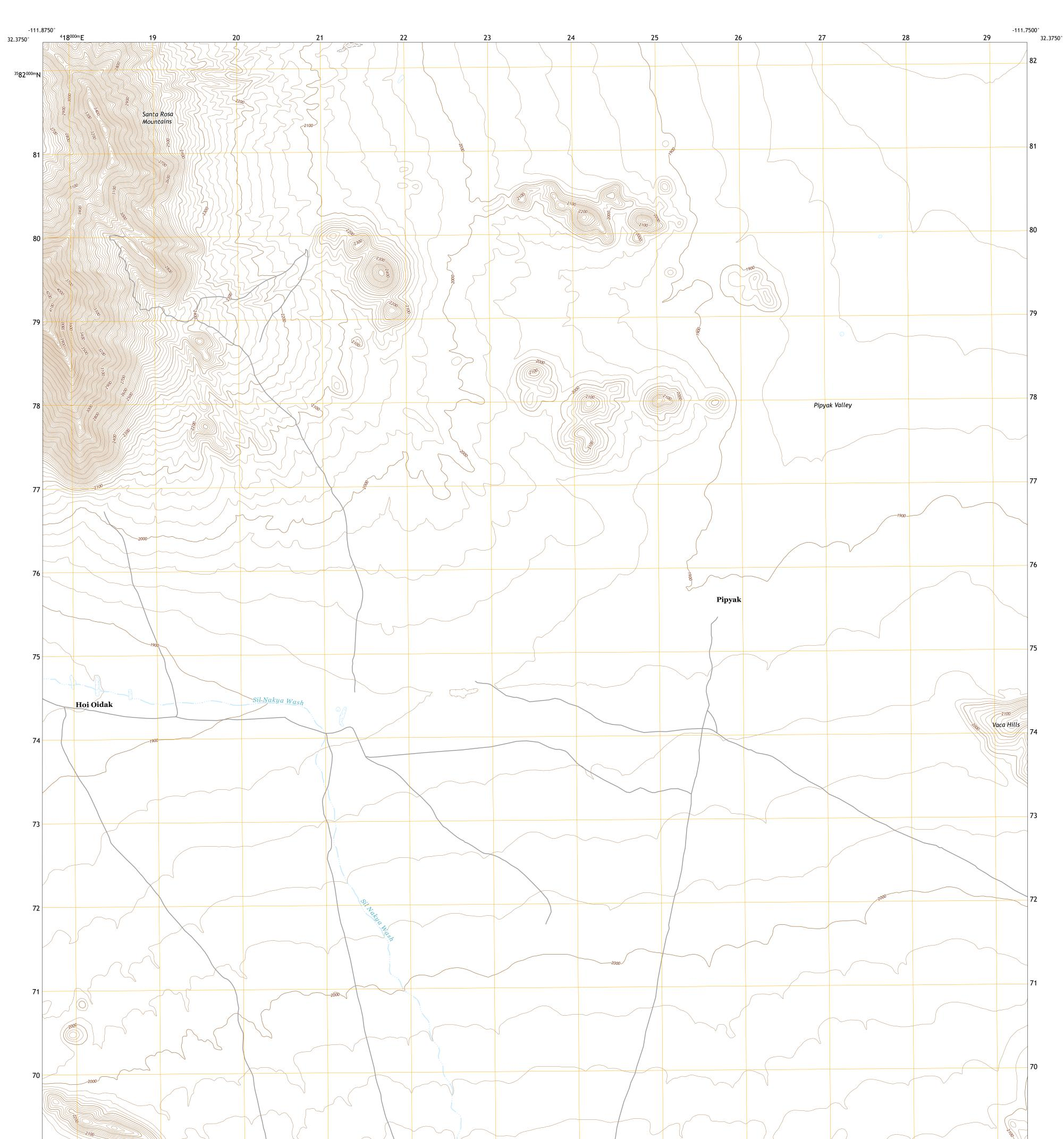



U.S. DEPARTMENT OF THE INTERIOR
U.S. GEOLOGICAL SURVEY






19

20

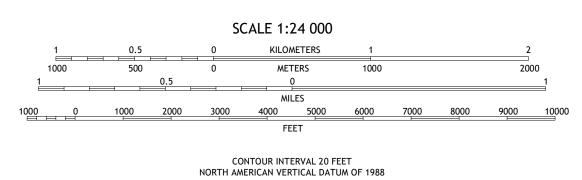
2200 Sil-Nakya Hills

32.2500°

-111.8750°

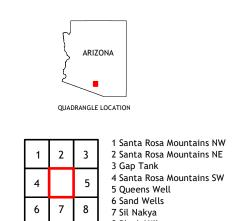


Grid Zone Designation 12S



This map was produced to conform with the National Geospatial Program US Topo Product Standard.

24



ADJOINING QUADRANGLES

8 Black Hills



28

27

³⁵69^{000m}N

-111.7500° 32.2500°

429^{000m}E