


Produced by the United States Geological Survey

generalized for this map scale. Private lands within government reservations may not be shown. Obtain permission before

North American Datum of 1983 (NAD83) World Geodetic System of 1984 (WGS84). Projection and 1 000-meter grid:Universal Transverse Mercator, Zone 12R

This map is not a legal document. Boundaries may be

entering private lands.

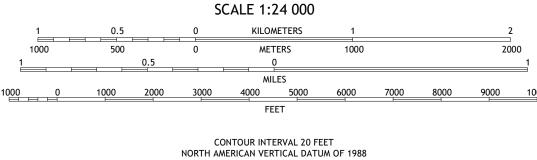


Grid Zone Designation

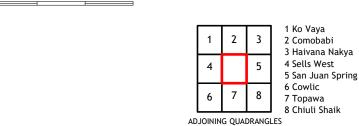
12S

12R

32°N



This map was produced to conform with the National Geospatial Program US Topo Product Standard.



ARIZONA

QUADRANGLE LOCATION

ROAD CLASSIFICATION

US Route

Secondary Hwy

Interstate Route

Local Road

State Route

4WD