



⁵33^{000m}E



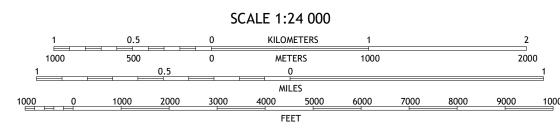
23

36.5000°

-110.7500°



Grid Zone Designation 12S



CONTOUR INTERVAL 20 FEET NORTH AMERICAN VERTICAL DATUM OF 1988

This map was produced to conform with the National Geospatial Program US Topo Product Standard.



ARIZONA