


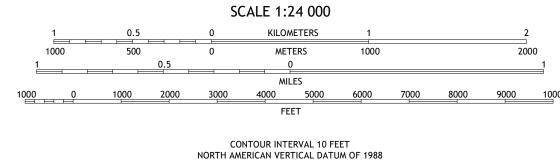


Produced by the United States Geological Survey

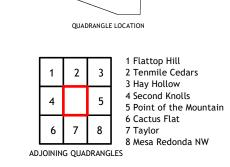


WD

Grid Zone Designati 12S



This map was produced to conform with the National Geospatial Program US Topo Product Standard.



ARIZONA

Secondary Hwy -

Interstate Route

Ramp

ROAD CLASSIFICATION

US Route

Local Connector —

State Route

Local Road

4WD