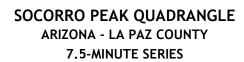
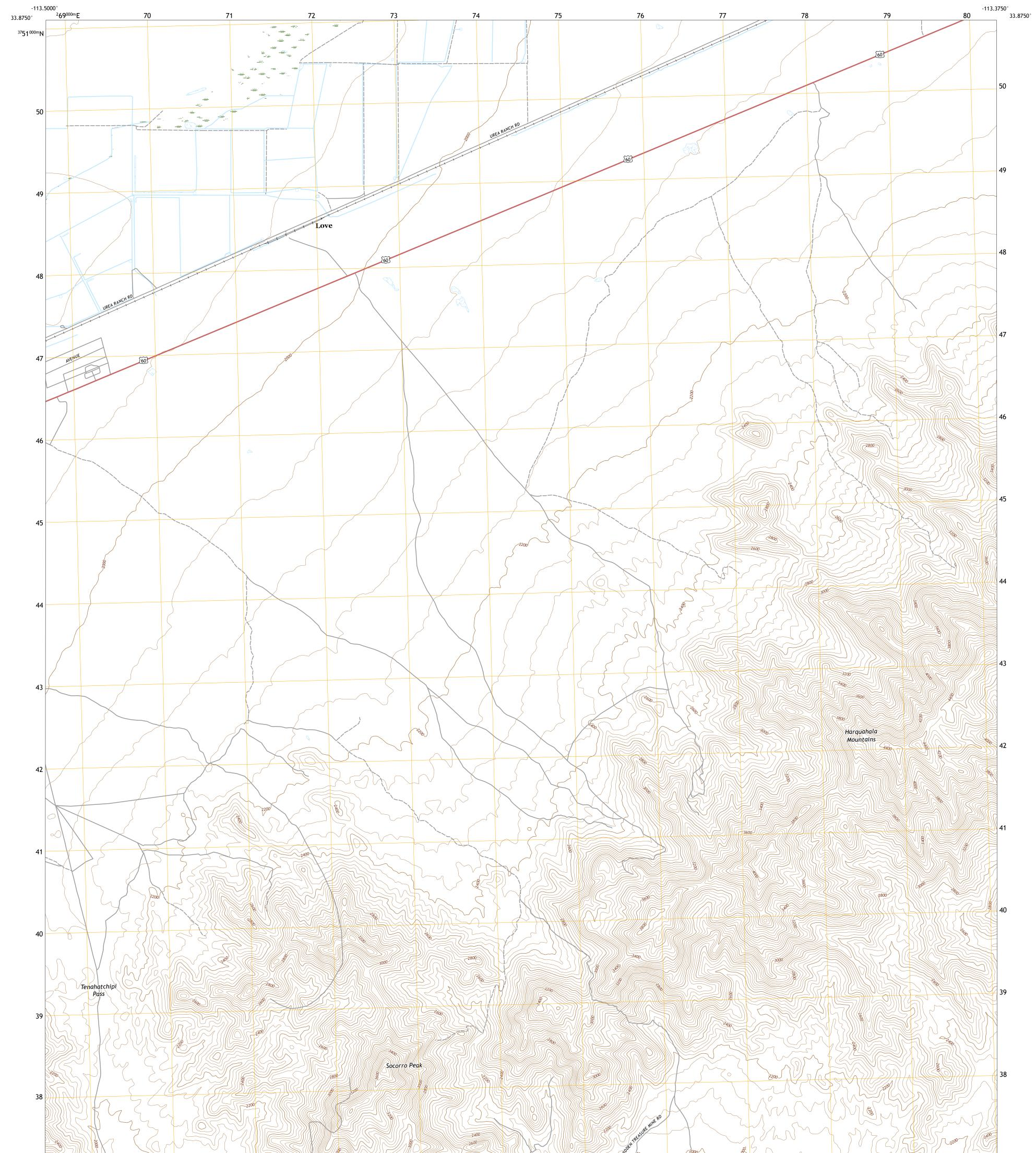


The National Map US Topo







Produced by the United States Geological Survey North American Datum of 1983 (NAD83) World Geodetic System of 1984 (WGS84). Projection and 1 000-meter grid:Universal Transverse Mercator, Zone 12S This map is not a legal document. Boundaries may be generalized for this map scale. Private lands within government reservations may not be shown. Obtain permission before entering private lands.

 Imagery......NAIP, May 2015 - October 2015

 Roads.....NAIP, May 2015 - October 2015

 Roads......Naional Bureau, 2018

 Names......GNIS, 1980 - 1984

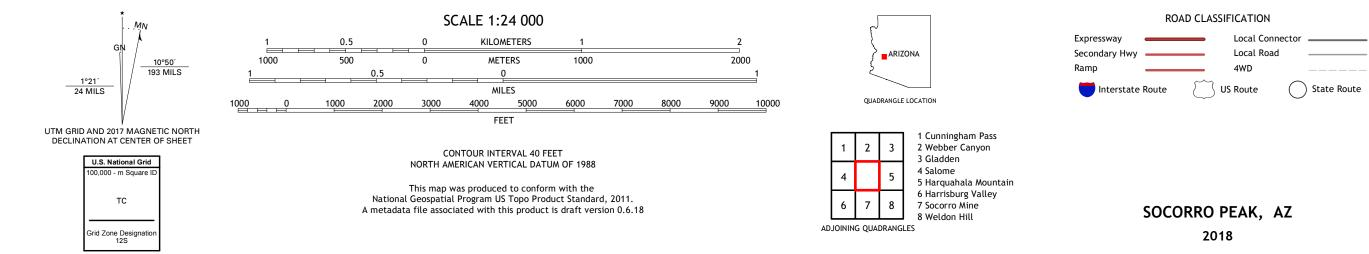
 Hydrography......Sational Hydrography Dataset, 2006 - 2015

 Contours......National Elevation Dataset, 2003

 Boundaries......Multiple sources; see metadata file 2015

 Public Land Survey System.......BLM, 2017

 Wetlands......FWS National Wetlands Inventory Not Available



NSN. 7 6 4 3 0 1 6 3 5 5 1 0 6 NGA REF NO. US GSX24 K 4 1 9 6 7