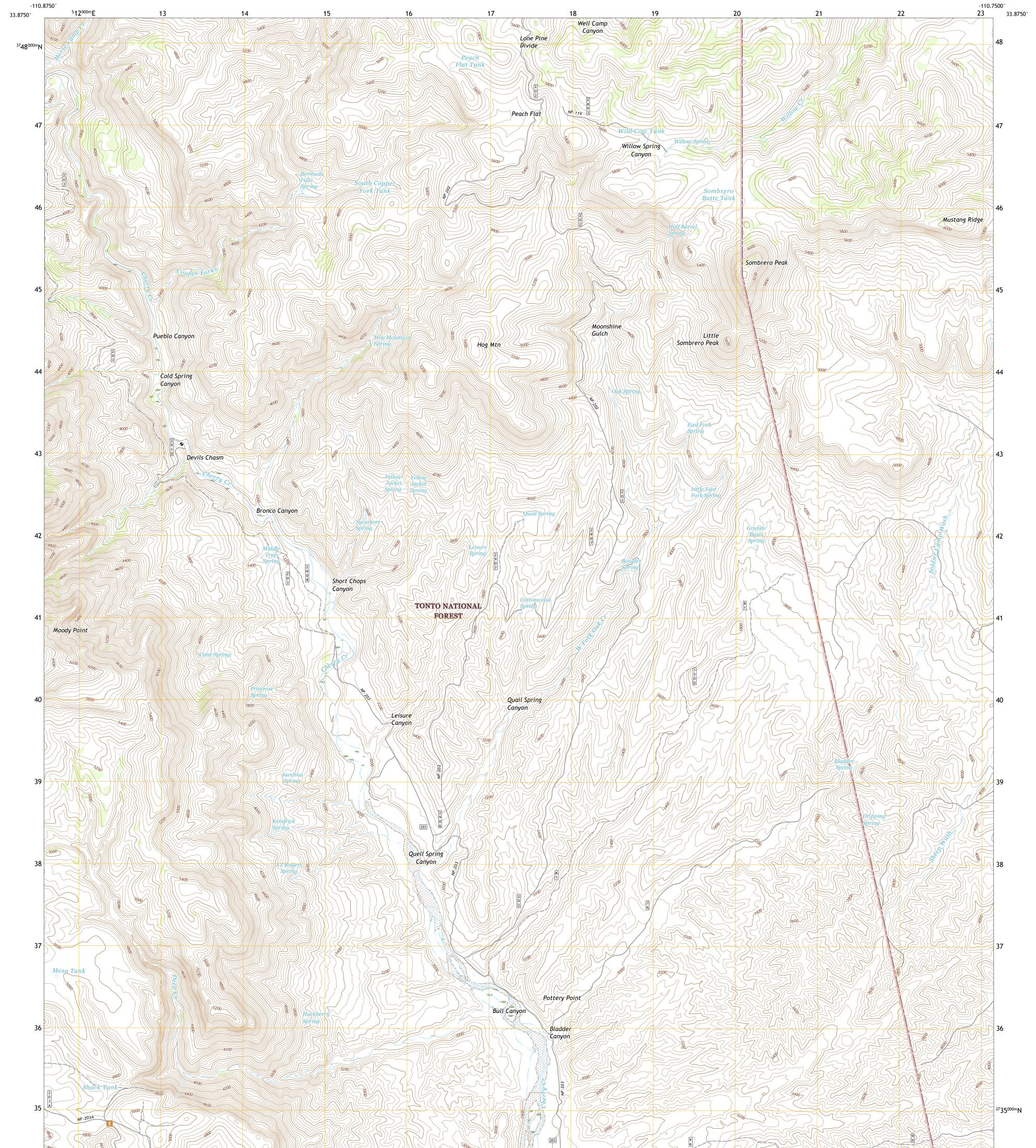


## U.S. DEPARTMENT OF THE INTERIOR U.S. GEOLOGICAL SURVEY



USEST SEPARCE USEST SEPARCE


SOMBRERO PEAK QUADRANGLE ARIZONA - GILA COUNTY 7.5-MINUTE SERIES

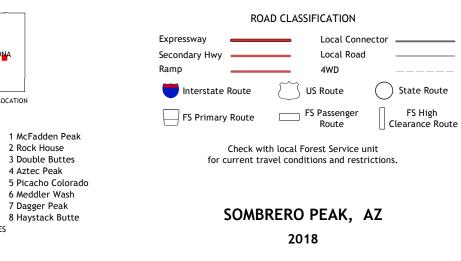




**Produced by the United States Geological Survey** North American Datum of 1983 (NAD83) World Geodetic System of 1984 (WGS84). Projection and 1 000-meter grid:Universal Transverse Mercator, Zone 12S This map is not a legal document. Boundaries may be generalized for this map scale. Private lands within government reservations may not be shown. Obtain permission before entering private lands.

\_\_\_\_\_0°6′ \_\_\_\_\_2 MILS





1 McFadden Peak

2 Rock House

3 Double Buttes 4 Aztec Peak

6 Meddler Wash

8 Haystack Butte

7 Dagger Peak