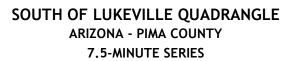

Science for a changing world

U.S. DEPARTMENT OF THE INTERIOR U.S. GEOLOGICAL SURVEY









Produced by the United States Geological Survey North American Datum of 1983 (NAD83) World Geodetic System of 1984 (WGS84). Projection and 1 000-meter grid:Universal Transverse Mercator, Zone 12R This map is not a legal document. Boundaries may be generalized for this map scale. Private lands within government reservations may not be shown. Obtain permission before entering private lands.

 Imagery......NAIP, July 2015 - October 2015

 Roads......NAIP, July 2015 - October 2015

 Roads......Naional Bureau, 2018

 Names......GNIS, 1980 - 2018

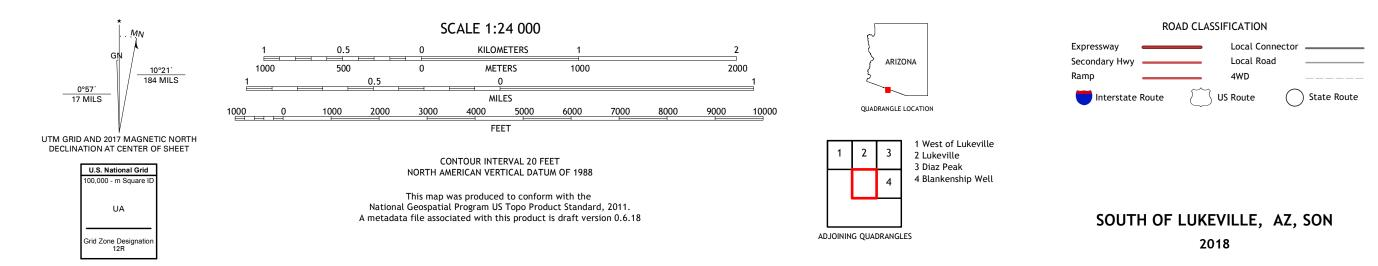
 Hydrography......National Hydrography Dataset, 2003 - 2015

 Contours.....National Elevation Dataset, 2012

 Boundaries.....Multiple sources; see metadata file 2016 - 2017

 Public Land Survey System......BLM, 2017

 Wetlands.....FWS National Wetlands Inventory Not Available



NSN. 7 6 4 3 0 1 6 3 5 5 1 1 8 NGA REF NO. US GS X 2 4 K 4 2 2 4 3