



The National Map
US Topo



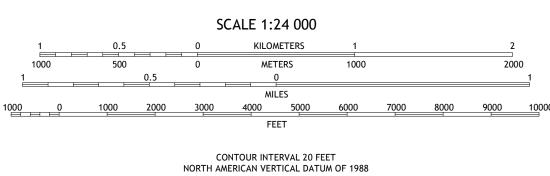
Produced by the United States Geological Survey

North American Datum of 1983 (NAD83) World Geodetic System of 1984 (WGS84). Projection and 1 000-meter grid:Universal Transverse Mercator, Zone 12R

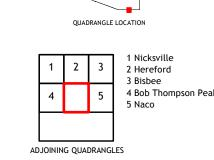


WV

Grid Zone Designation 12R



This map was produced to conform with the National Geospatial Program US Topo Product Standard, 2011. A metadata file associated with this product is draft version 0.6.18



ARIZONA

ROAD CLASSIFICATION

US Route

Secondary Hwy

Interstate Route

Local Connector ——

State Route

Local Road

4WD