



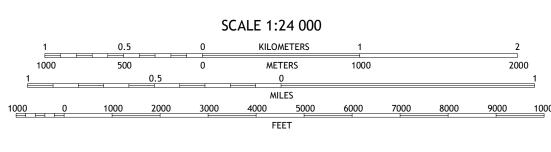
34.3750°





XC

Grid Zone Designation 12S



CONTOUR INTERVAL 20 FEET NORTH AMERICAN VERTICAL DATUM OF 1988 This map was produced to conform with the National Geospatial Program US Topo Product Standard, 2011. A metadata file associated with this product is draft version 0.6.18



ADJOINING QUADRANGLES

5 Goat Spring

8 Cow Springs

6 Coyote Hills 7 Nelson Reservoir NE





