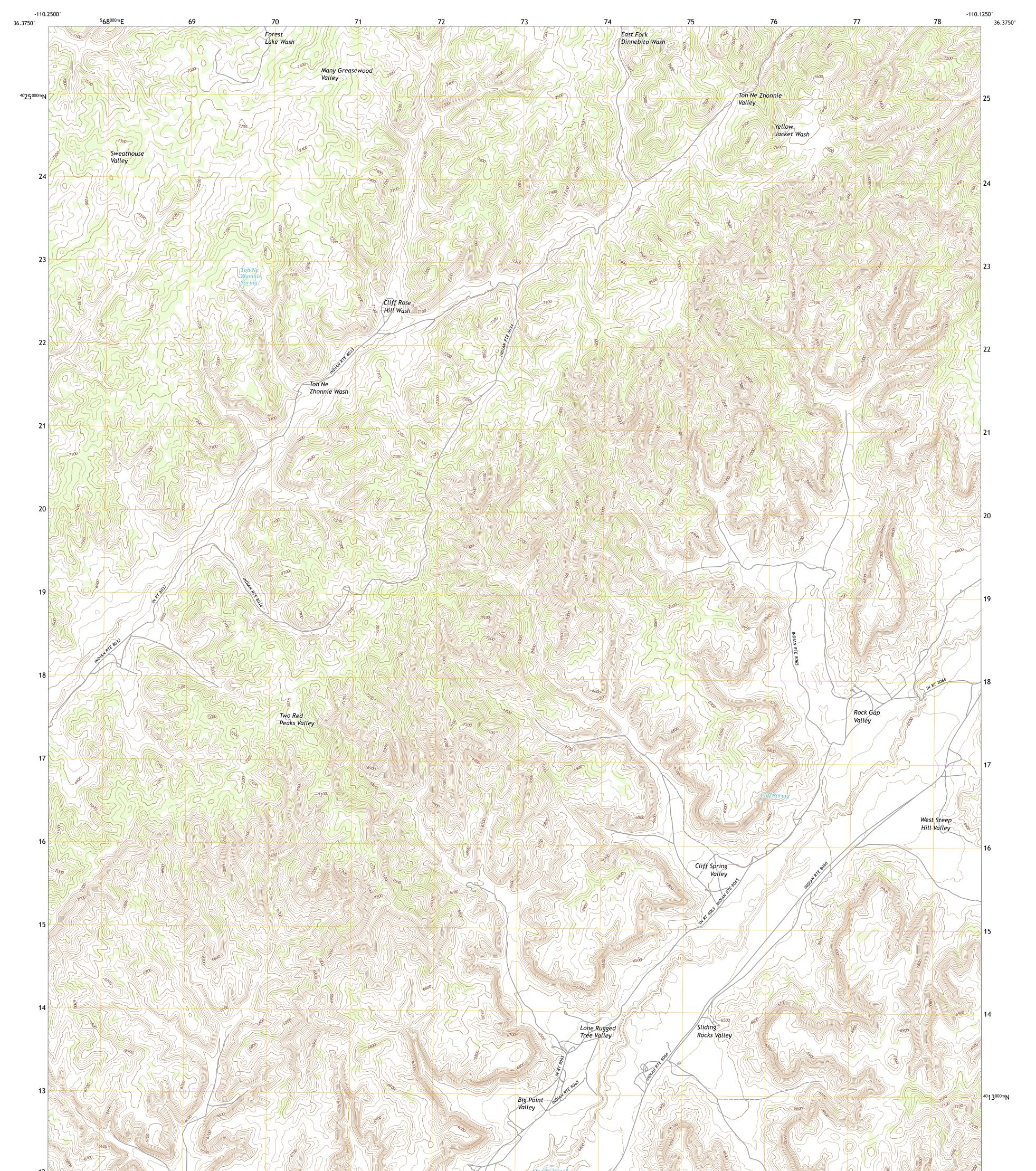
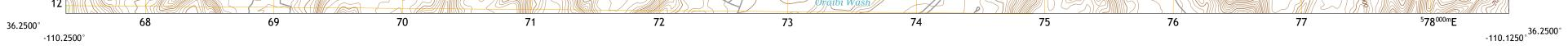


## U.S. DEPARTMENT OF THE INTERIOR U.S. GEOLOGICAL SURVEY



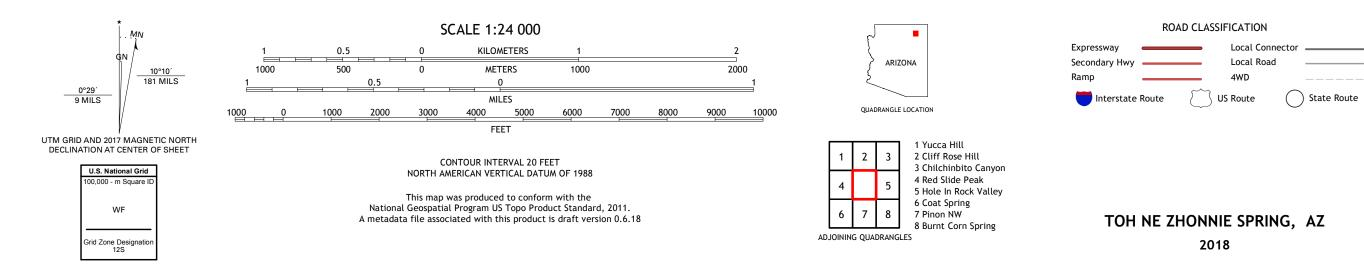
TOH NE ZHONNIE SPRING QUADRANGLE ARIZONA - NAVAJO COUNTY 7.5-MINUTE SERIES





Produced by the United States Geological Survey North American Datum of 1983 (NAD83) World Geodetic System of 1984 (WGS84). Projection and 1 000-meter grid:Universal Transverse Mercator, Zone 125 This map is not a legal document. Boundaries may be generalized for this map scale. Private lands within government reservations may not be shown. Obtain permission before entering private lands.

Imagery......NAIP, June 2015 - August 2015 Roads......ORIS, 1980 - 2011 Names......GNIS, 1980 - 2011 Hydrography......GNIS, 1980 - 2011 Hydrography Dataset, 2005 - 2006 Contours.....National Hydrography Dataset, 2005 - 2006 Contours.....National Elevation Dataset, 1999 Boundaries.....Multiple sources; see metadata file 2016 - 2017 Public Land Survey System......BLM, 2017 Wetlands......BLM, 2017



## NSN. 7 6 4 3 0 1 6 3 5 5 2 4 9 NGA REF NO. US GSX 2 4 K 7 1 8 5 2