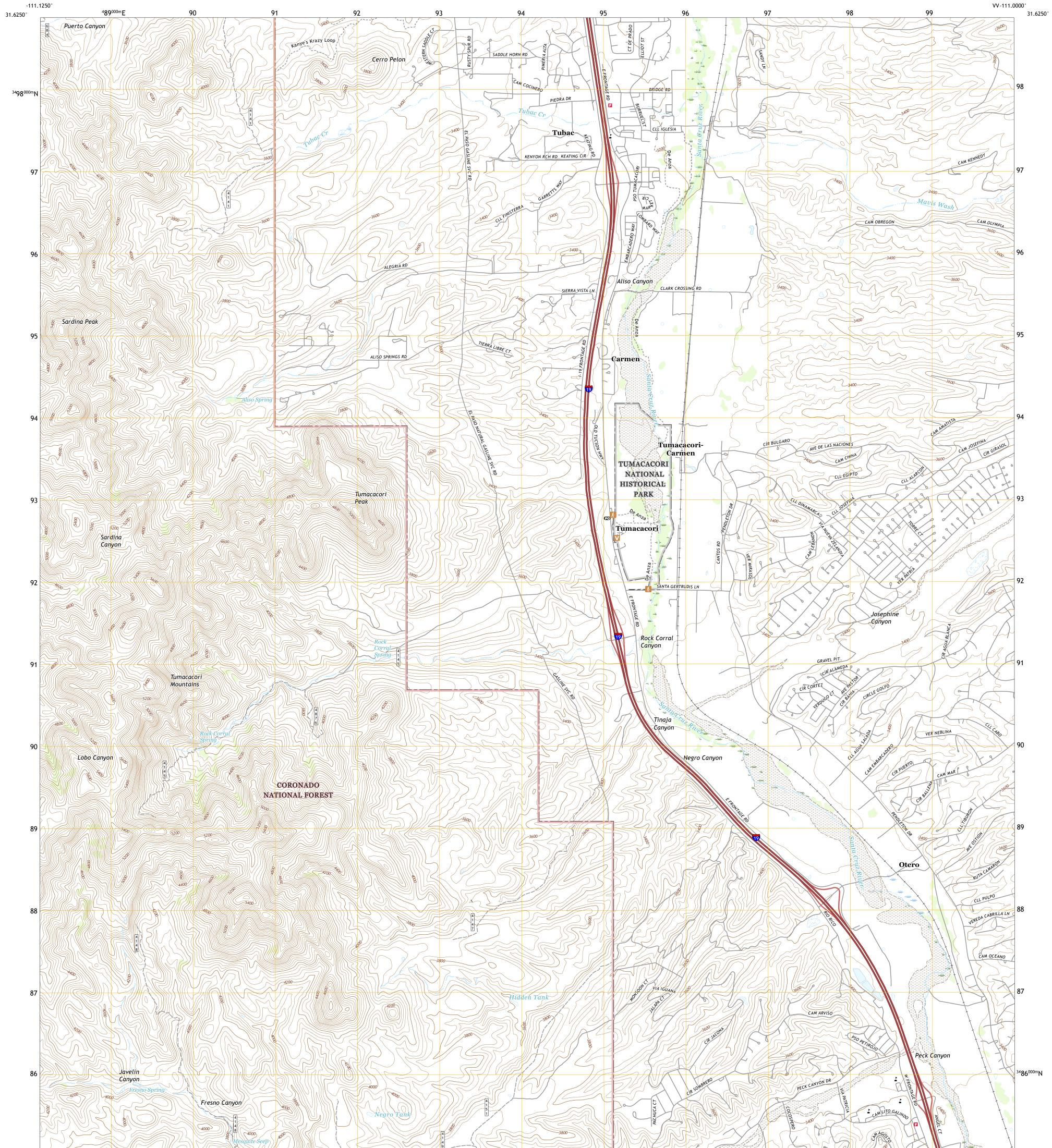


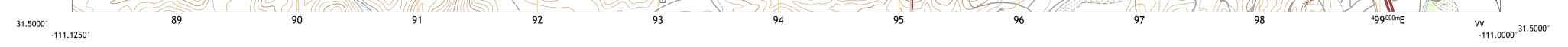
## U.S. DEPARTMENT OF THE INTERIOR U.S. GEOLOGICAL SURVEY

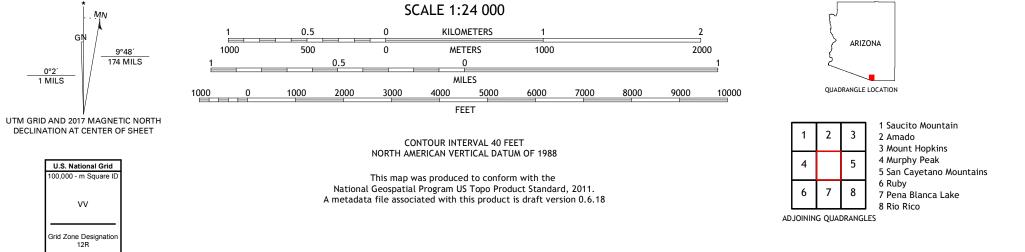
The National Map US Topo

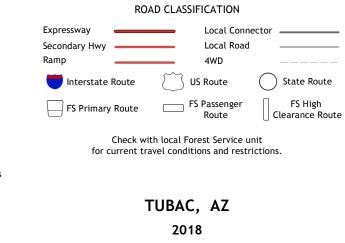
ULS SPAce

TUBAC QUADRANGLE ARIZONA - SANTA CRUZ COUNTY 7.5-MINUTE SERIES









## NSN. 7 6 4 3 0 1 6 3 5 5 2 8 1 NGA REF NO. US GS X 2 4 K 4 5 8 2 4