


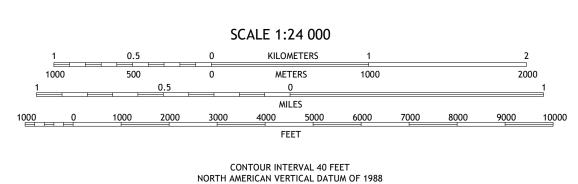
90

31.5000°

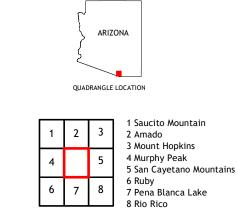
-111.1250°



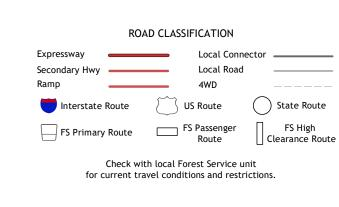
Grid Zone Designation 12R

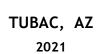


This map was produced to conform with the National Geospatial Program US Topo Product Standard.



ADJOINING QUADRANGLES







-111.0000° 31.5000°