
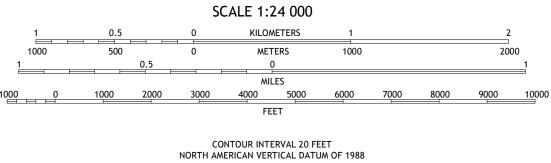




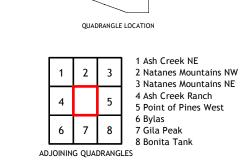
Produced by the United States Geological Survey



Grid Zone Designation 12S



This map was produced to conform with the National Geospatial Program US Topo Product Standard, 2011. A metadata file associated with this product is draft version 0.6.18



ARIZONA

ROAD CLASSIFICATION

US Route

Secondary Hwy -

Interstate Route

Local Connector _____

State Route

Local Road

4WD