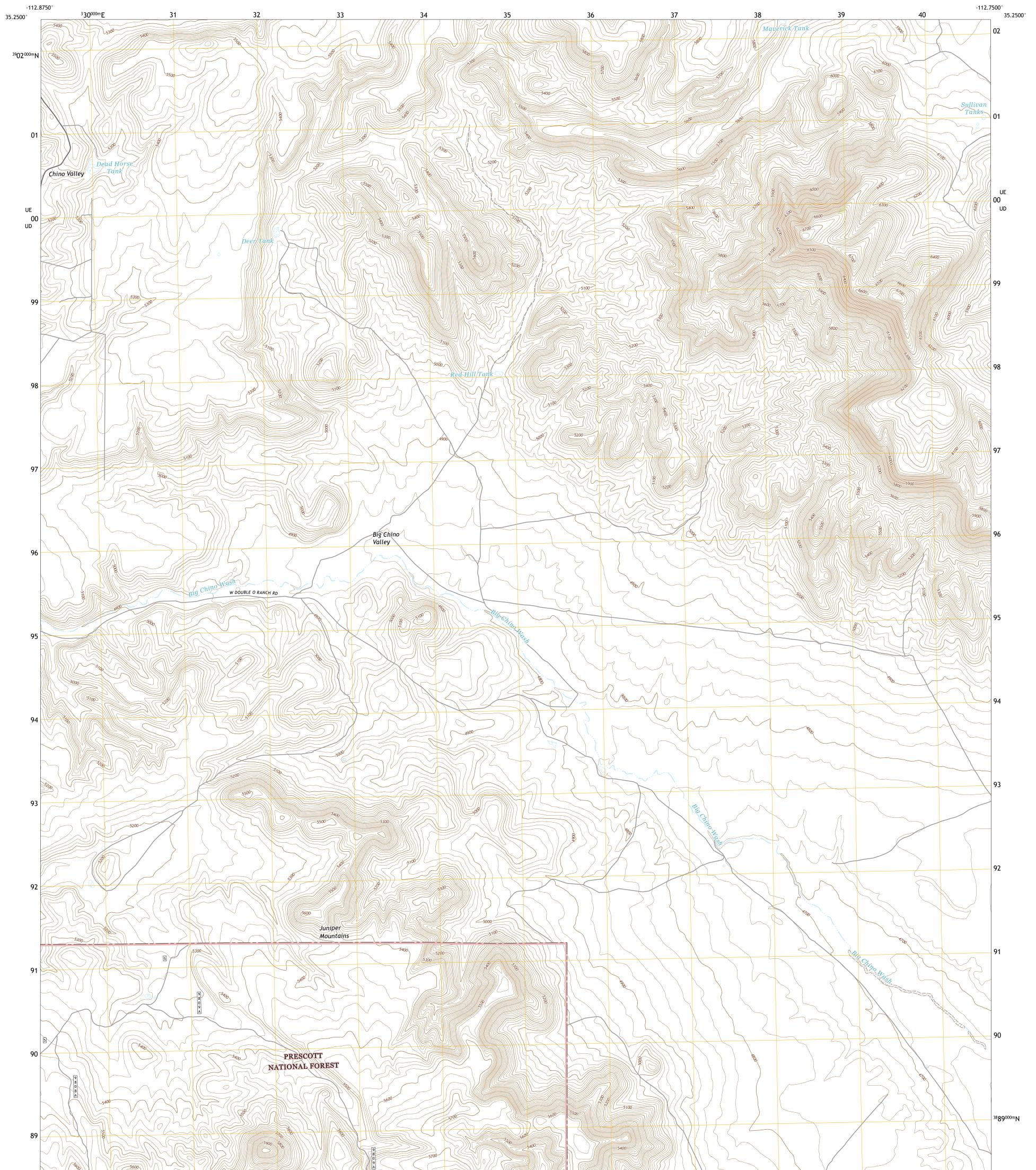


## U.S. DEPARTMENT OF THE INTERIOR U.S. GEOLOGICAL SURVEY



UTS STATE

TURKEY CANYON NE QUADRANGLE ARIZONA - YAVAPAI COUNTY 7.5-MINUTE SERIES



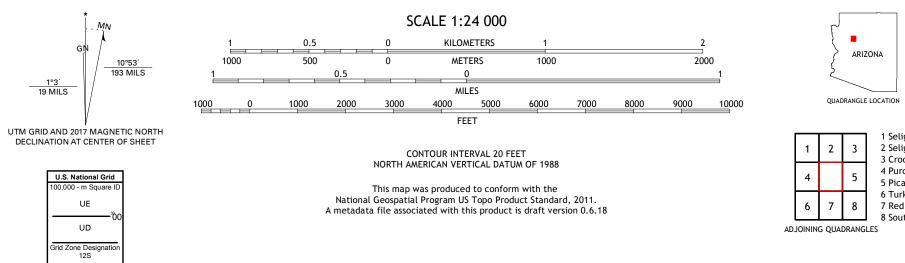


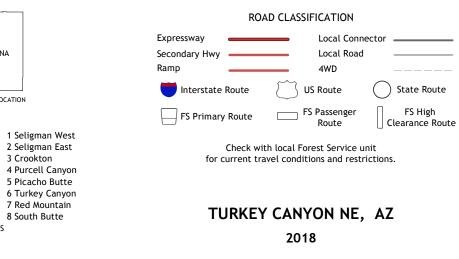
**Produced by the United States Geological Survey** North American Datum of 1983 (NAD83) World Geodetic System of 1984 (WGS84). Projection and 1 000-meter grid:Universal Transverse Mercator, Zone 12S This map is not a legal document. Boundaries may be generalized for this map scale. Private lands within government reservations may not be shown. Obtain permission before entering private lands.

GŅ

UE

1°3′ 19 MILS





1 Seligman West 2 Seligman East

5 Picacho Butte

7 Red Mountain 8 South Butte

6 Turkey Canyon

3 Crookton