

Local Road

State Route


4WD

US Route

Secondary Hwy -

Interstate Route

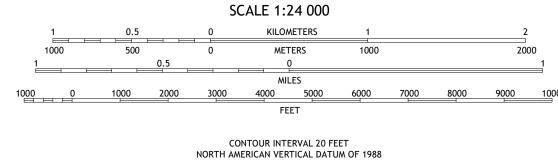
North American Datum of 1983 (NAD83) World Geodetic System of 1984 (WGS84). Projection and 1 000-meter grid:Universal Transverse Mercator, Zone 12S



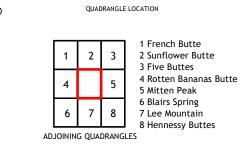
WE

WD

Grid Zone Designation 12S



This map was produced to conform with the National Geospatial Program US Topo Product Standard.



ARIZONA