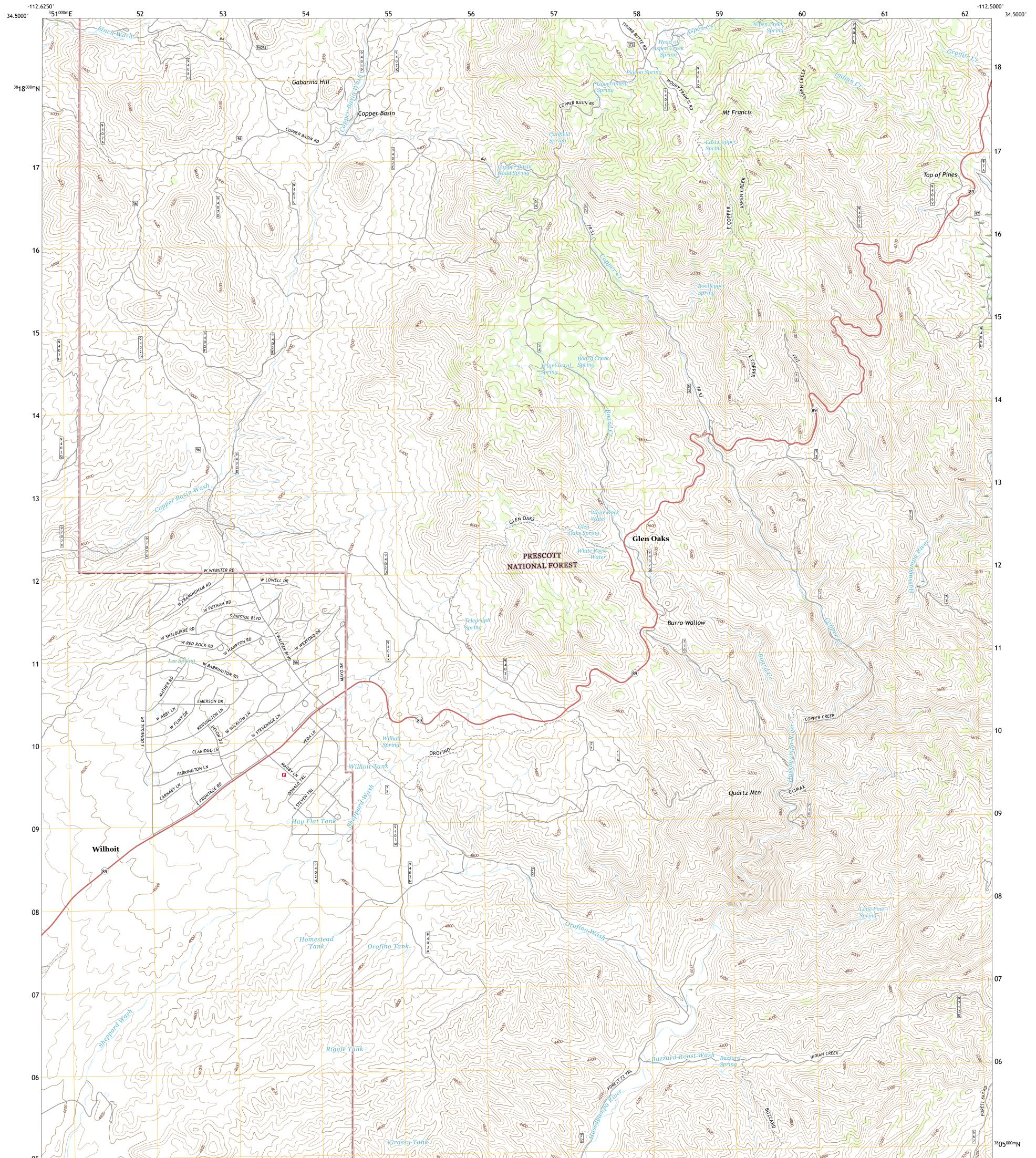


U.S. DEPARTMENT OF THE INTERIOR U.S. GEOLOGICAL SURVEY



USSEST SEPARCE USSEST

WILHOIT QUADRANGLE ARIZONA - YAVAPAI COUNTY 7.5-MINUTE SERIES




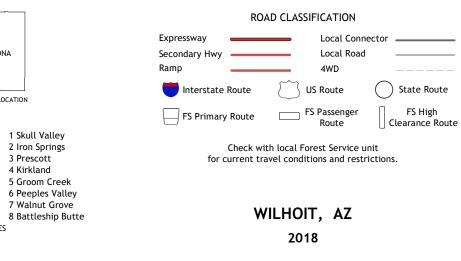


Produced by the United States Geological Survey North American Datum of 1983 (NAD83) World Geodetic System of 1984 (WGS84). Projection and 1 000-meter grid:Universal Transverse Mercator, Zone 12S This map is not a legal document. Boundaries may be generalized for this map scale. Private lands within government reservations may not be shown. Obtain permission before entering private lands.

```
Imagery......NAIP, May 2015 - August 2015
Roads......U.S. Census Bureau, 2018
Roads within US Forest Service Lands.......FSTopo Data
with limited Forest Service updates, 2014 - 2018
Names......GNIS, 1980 - 2018
Hydrography......GNIS, 1980 - 2018
Contours.....Multiple sources; see metadata file 2016 - 2017
Public Land Survey System......BLM, 2017
Wetlands......FWS National Wetlands Inventory 1980 - 1981
```

0°53′ 16 MILS





1 Skull Valley 2 Iron Springs 3 Prescott

4 Kirkland

5 Groom Creek

7 Walnut Grove

NSN. 7643016355449102 NGA REF NO. US GS X 24 K 4 9102