

Beaver Mtn 8

47N08

47N08 47N40 WEYERHAEUSER ROAD

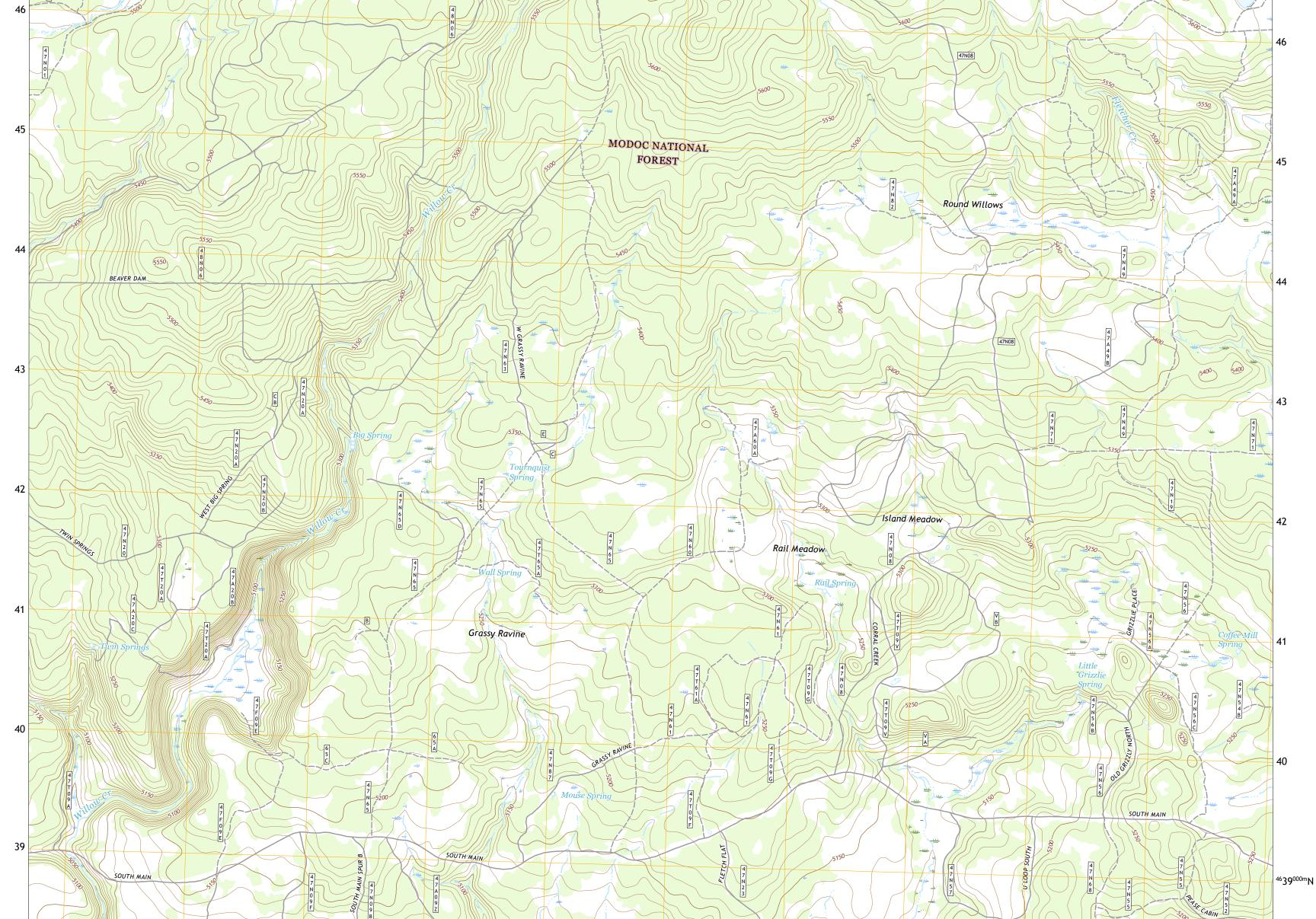
CREEK

Long Meadow

48

47

47N40






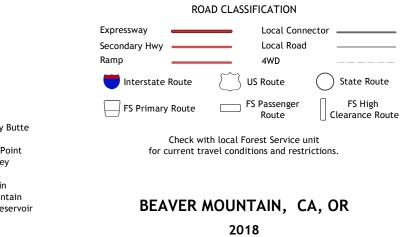
Produced by the United States Geological Survey North American Datum of 1983 (NAD83) World Geodetic System of 1984 (WGS84). Projection and 1 000-meter grid:Universal Transverse Mercator, Zone 10T This map is not a legal document. Boundaries may be generalized for this map scale. Private lands within government reservations may not be shown. Obtain permission before entering private lands.

48

47

Public Land Survey System......BLM, 2016 - 2018 Wetlands......FWS National Wetlands Inventory 1981 - 1982





## NSN. 7643016355622 NGA REF NO. US GS X 24 K 2947