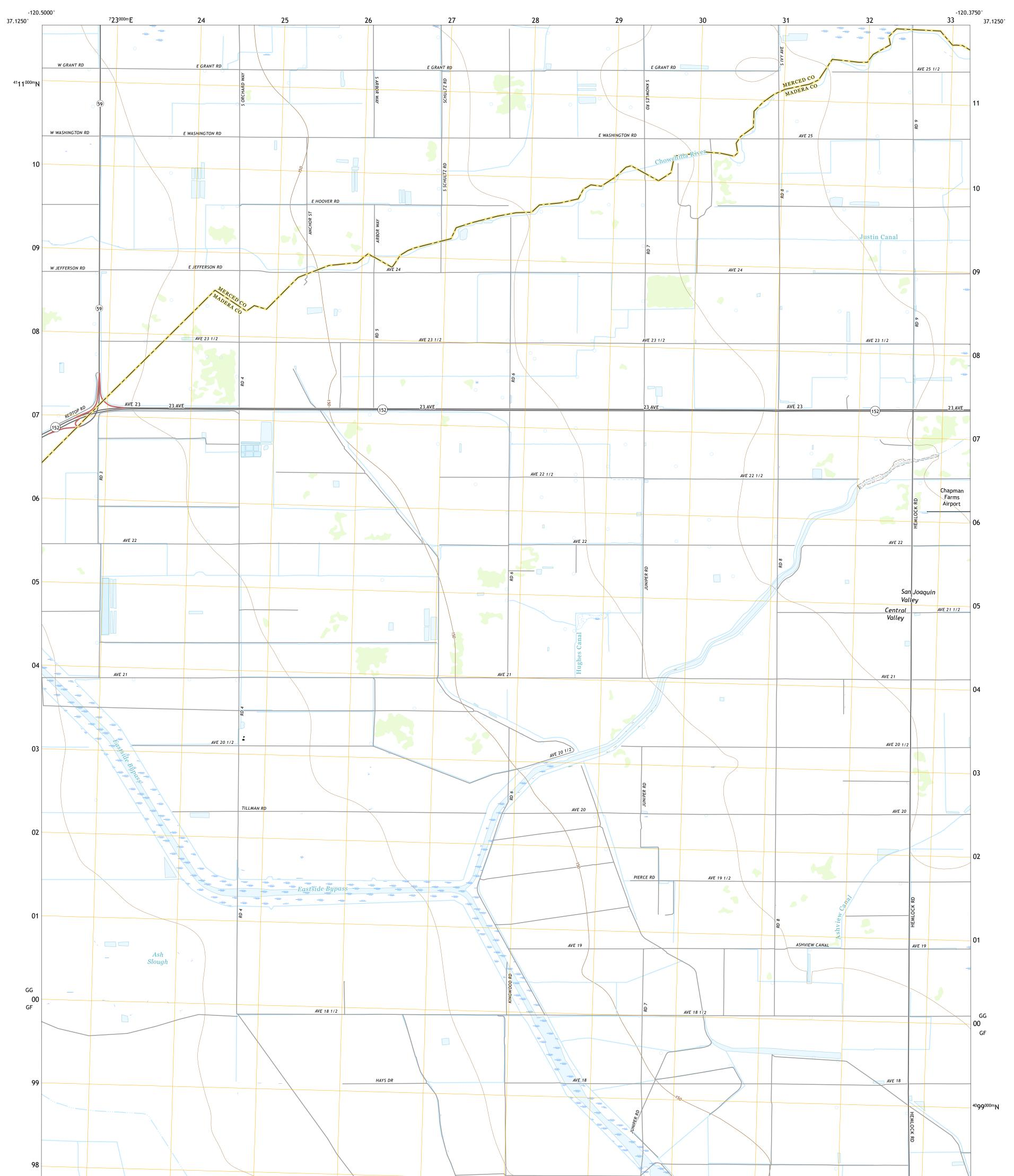





BLISS RANCH QUADRANGLE CALIFORNIA 7.5-MINUTE SERIES





Produced by the United States Geological Survey North American Datum of 1983 (NAD83) World Geodetic System of 1984 (WGS84). Projection and 1 000-meter grid:Universal Transverse Mercator, Zone 10S This map is not a legal document. Boundaries may be generalized for this map scale. Private lands within government reservations may not be shown. Obtain permission before entering private lands.

Imagery.... Roads..... Names.....NAIP, June 2020 - June 2020 U.S. Census Bureau, 2016 - 2021GNIS, 1981 - 2018

 Hydrography......ONS, 1981 - 2018

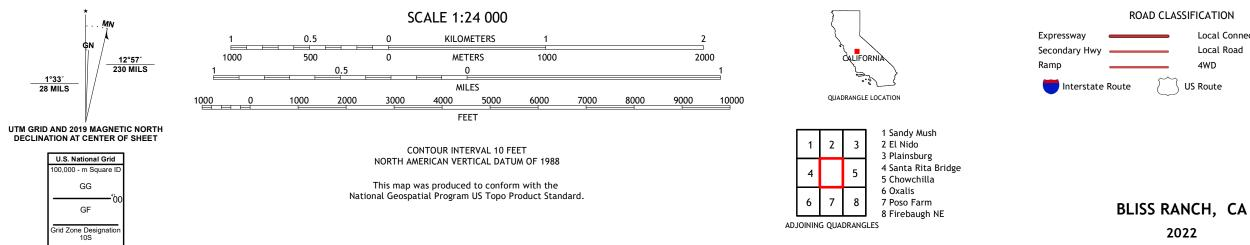
 Hydrography......National Hydrography Dataset, 2000 - 2021

 Contours.....National Elevation Dataset, 2008

 Boundaries......Multiple sources; see metadata file 2019 - 2021

 Public Land Survey System.......BLM, 2020

 Wetlands......FWS National Wetlands Inventory 1987





2022

