


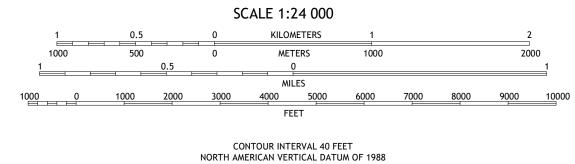
Produced by the United States Geological Survey

North American Datum of 1983 (NAD83) World Geodetic System of 1984 (WGS84). Projection and 1 000-meter grid:Universal Transverse Mercator, Zone 11S

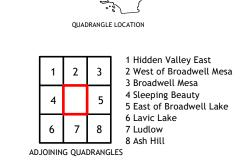


NU

Grid Zone Designation



This map was produced to conform with the National Geospatial Program US Topo Product Standard.



Ramp