




Produced by the United States Geological Survey

North American Datum of 1983 (NAD83) World Geodetic System of 1984 (WGS84). Projection and

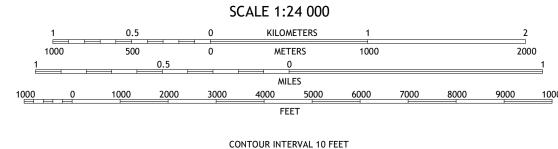
1 000-meter grid:Universal Transverse Mercator, Zone 10S

This map is not a legal document. Boundaries may be



FG

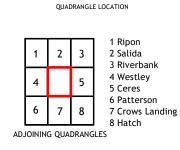
Grid Zone Designati 10S



NORTH AMERICAN VERTICAL DATUM OF 1988

This map was produced to conform with the

National Geospatial Program US Topo Product Standard.



ROAD CLASSIFICATION

US Route

Local Road

State Route

4WD

Secondary Hwy

Interstate Route

Ramp