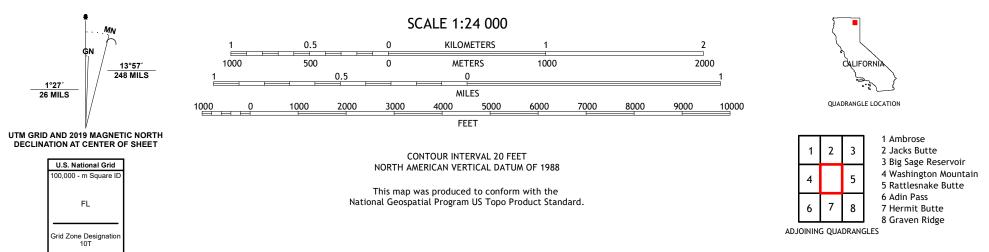


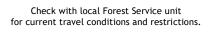
Produced by the United States Geological Survey North American Datum of 1983 (NAD83) World Geodetic System of 1984 (WGS84). Projection and 1 000-meter grid:Universal Transverse Mercator, Zone 10T This map is not a legal document. Boundaries may be generalized for this map scale. Private lands within government reservations may not be shown. Obtain permission before entering private lands.

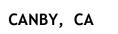
Imagery......NAIP, July 2020 - July 2020 Roads.....U.S. Census Bureau, 2016 - 2016 Roads within US Forest Service Lands......FSTopo Data with limited Forest Service updates, 2017 Names......GNIS, 1981 - 2020 Hydrography.....National Hydrography Dataset, 2003 - 2021 Contours.....Multiple sources; see metadata file 2017 - 2021 Public Land Survey System......BLM, 2020 Wetlands......BLM, 2020



ROAD CLASSIFICATION







2021