


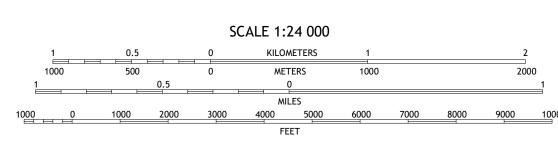
25

35.8750°

-121.6250°



Grid Zone Designatio 10S

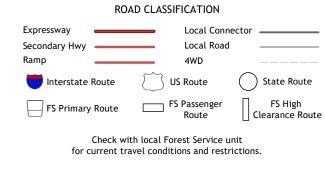


CONTOUR INTERVAL 20 FEET NORTH AMERICAN VERTICAL DATUM OF 1988 This map was produced to conform with the National Geospatial Program US Topo Product Standard.



ADJOINING QUADRANGLES





CAPE SAN MARTIN OE W, CA 2021

⁶35^{000m}E

-121.5000° 35.8750°