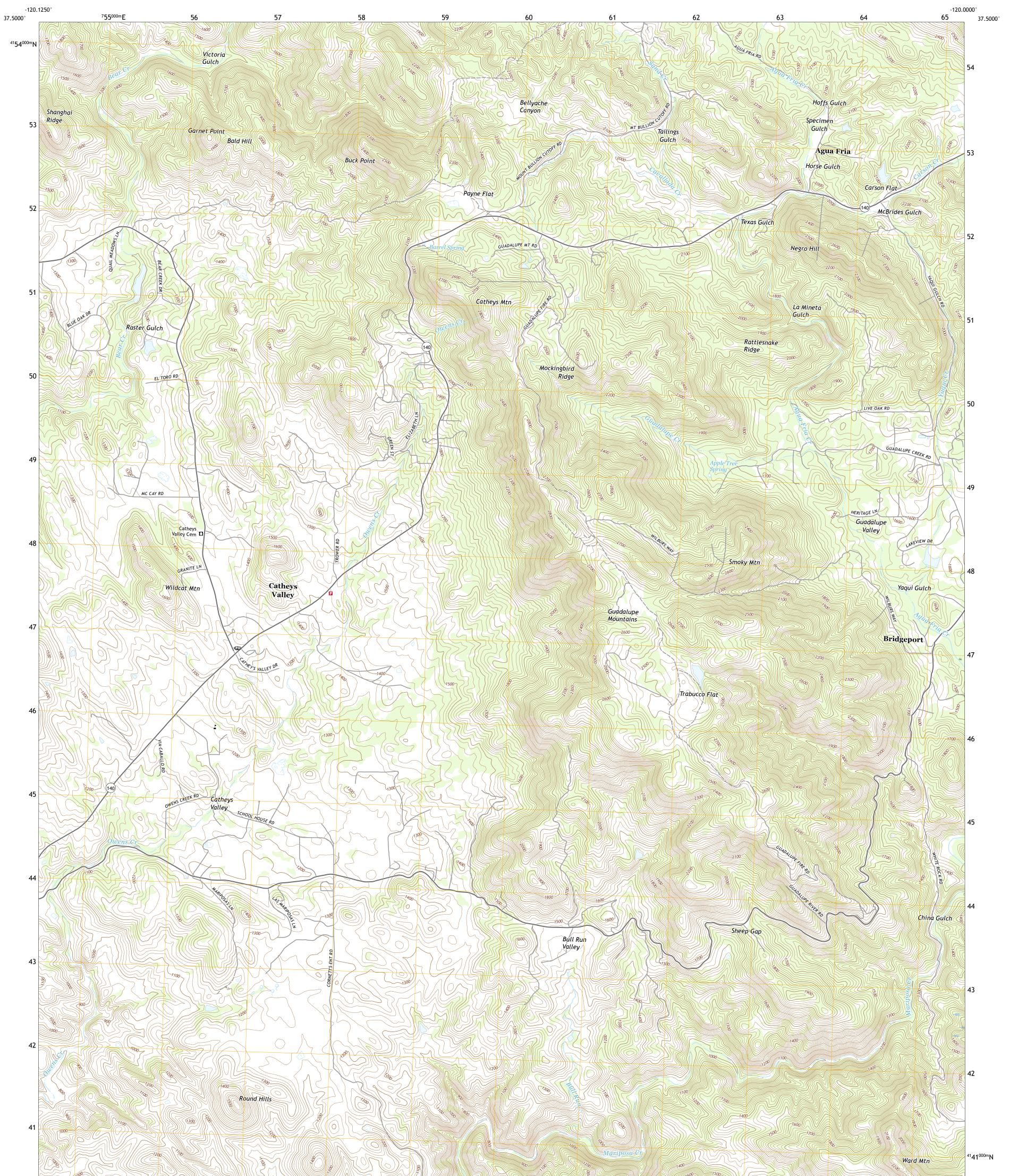
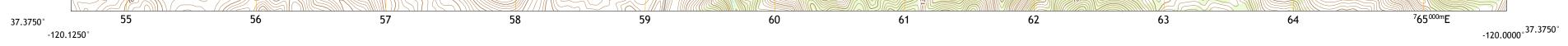




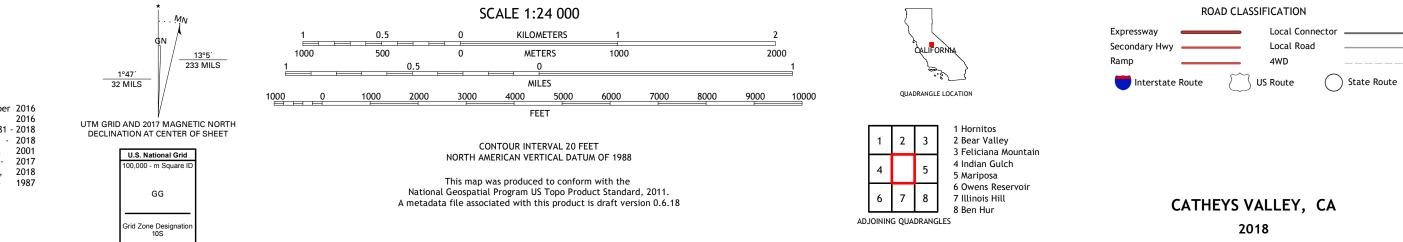
CATHEYS VALLEY QUADRANGLE CALIFORNIA - MARIPOSA COUNTY 7.5-MINUTE SERIES





Produced by the United States Geological Survey North American Datum of 1983 (NAD83) World Geodetic System of 1984 (WGS84). Projection and 1 000-meter grid:Universal Transverse Mercator, Zone 10S\11S This map is not a legal document. Boundaries may be generalized for this map scale. Private lands within government reservations may not be shown. Obtain permission before entering private lands.

Imagery......NAIP, June 2016 - October 2016Roads......U.S.CensusNames......GNIS, 1981 - 2018Hydrography.....National Hydrography Dataset, 2002 - 2018Contours.....National Elevation Dataset, 2001Boundaries.....Multiple sources; see metadata file 2016 - 2017Public Land Survey System.....BLM, 2018Wetlands.....FWS National Wetlands Inventory 1983 - 1987



NSN. 7 6 4 3 0 1 6 3 5 5 8 8 6 NGA REF NO. US GSX24 K 7 6 7 0