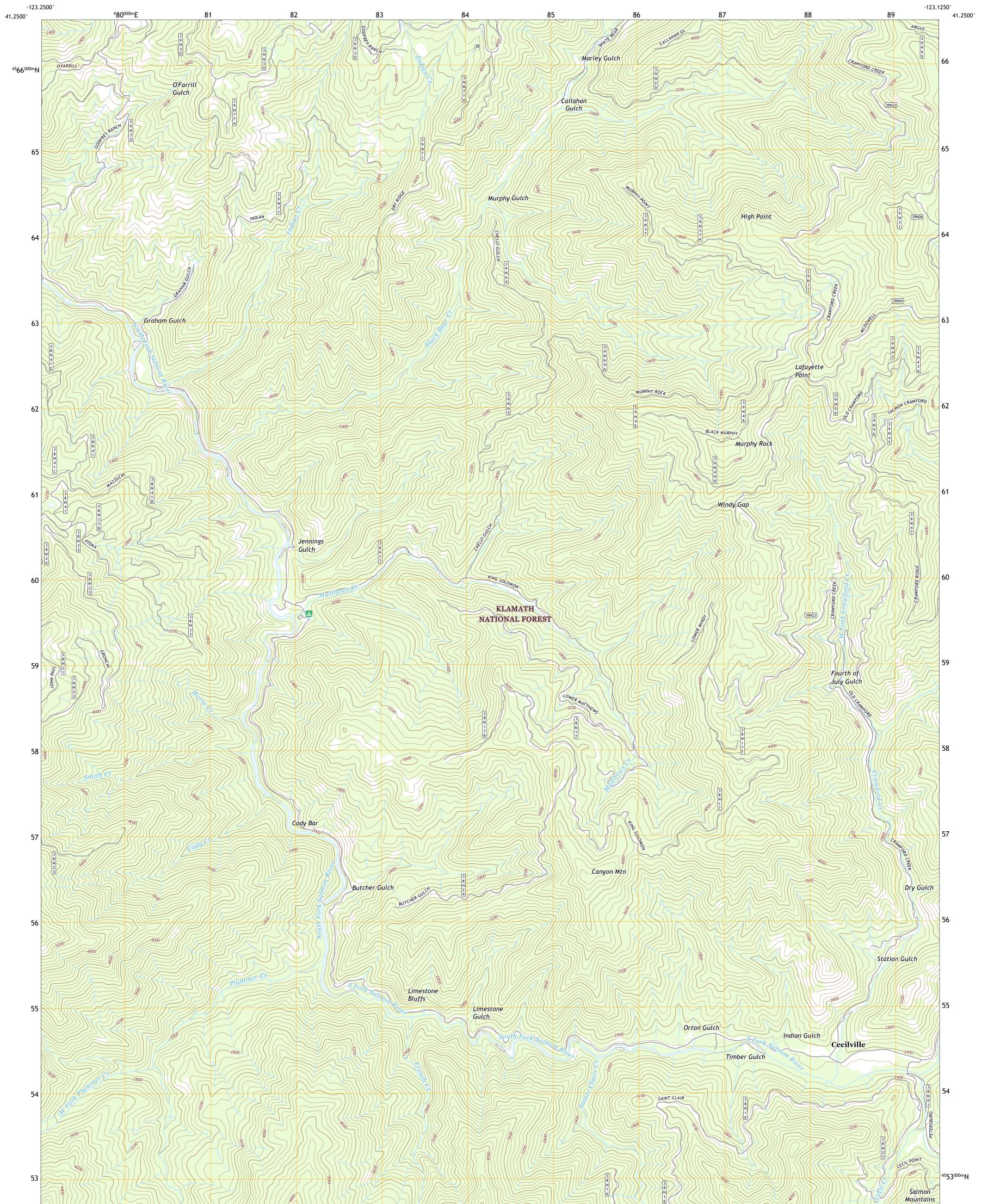




ULST SERVICE

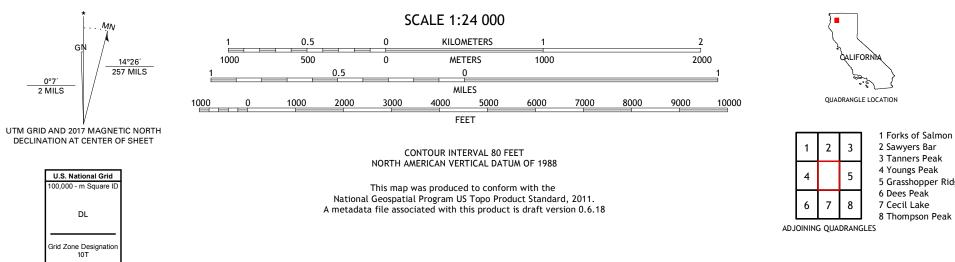
CECILVILLE QUADRANGLE CALIFORNIA - SISKIYOU COUNTY 7.5-MINUTE SERIES

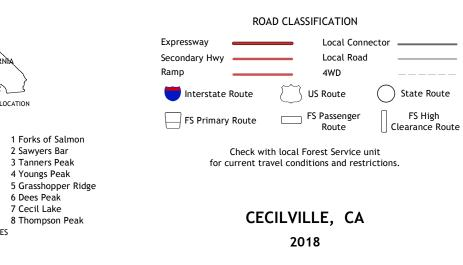




Produced by the United States Geological Survey North American Datum of 1983 (NAD83) World Geodetic System of 1984 (WGS84). Projection and 1 000-meter grid:Universal Transverse Mercator, Zone 10T This map is not a legal document. Boundaries may be generalized for this map scale. Private lands within government reservations may not be shown. Obtain permission before entering private lands.

Imagery	NAIP, July 2016 - October 2010				
Roads		U.S.	Census	Bureau,	2018
Roads within US Forest	Service L	_ands		FSTopo	Data
	with	limited Fo	orest Servi	ice updates,	2018
Names				GNIS,	1981
Hydrography	Natio	nal Hydrog	graphy Dat	taset, 2003 -	2017
Contours		National	Elevatio	n Dataset,	2001
BoundariesMultiple	sources;	see	metadat	a file	2015
Public Land Survey System.				BLM,	2018
WetlandsFWS	National	Wetlaı	nds Ir	iventory	1975





1 Forks of Salmon

NSN. 7643016355893