




USSEST SEPARCE USSEST

CHILAO FLAT QUADRANGLE CALIFORNIA - LOS ANGELES COUNTY 7.5-MINUTE SERIES





**Produced by the United States Geological Survey** North American Datum of 1983 (NAD83) World Geodetic System of 1984 (WGS84). Projection and 1 000-meter grid:Universal Transverse Mercator, Zone 11S This map is not a legal document. Boundaries may be generalized for this map scale. Private lands within government reservations may not be shown. Obtain permission before entering private lands.

.....NAIP, June 2016 - October 2016 Imagery... Roads..... 

 Imagery.
 NAIP, June 2016 - October 2016

 Roads.
 U.S.
 Census
 Bureau,
 2018

 Roads
 within
 US
 Forest
 Service
 Lands.
 FSTopo
 Data

 with limited
 Forest
 Service
 Lands.
 GNIS, 1981 - 2017


 Hydrography.
 National
 Hydrography
 Dataset, 2001 - 2017

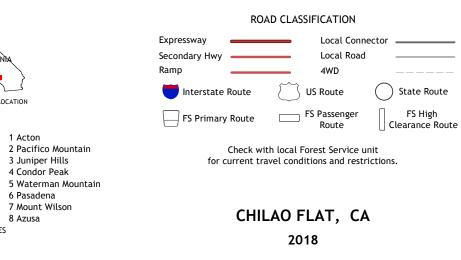
 Contours.
 National
 Elevation
 Dataset, 1999 - 2018

 Boundaries.
 Multiple
 sources;
 see
 metadata
 file
 2015

 Public
 Land
 Survey
 System
 BLM, 2018
 Wetlands.
 Inventory
 1976 - 2005

0°36′ 11 MILS





## NSN. 7643016355924 NGA REF NO. US GS X 24 K 8511