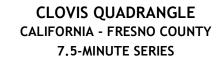
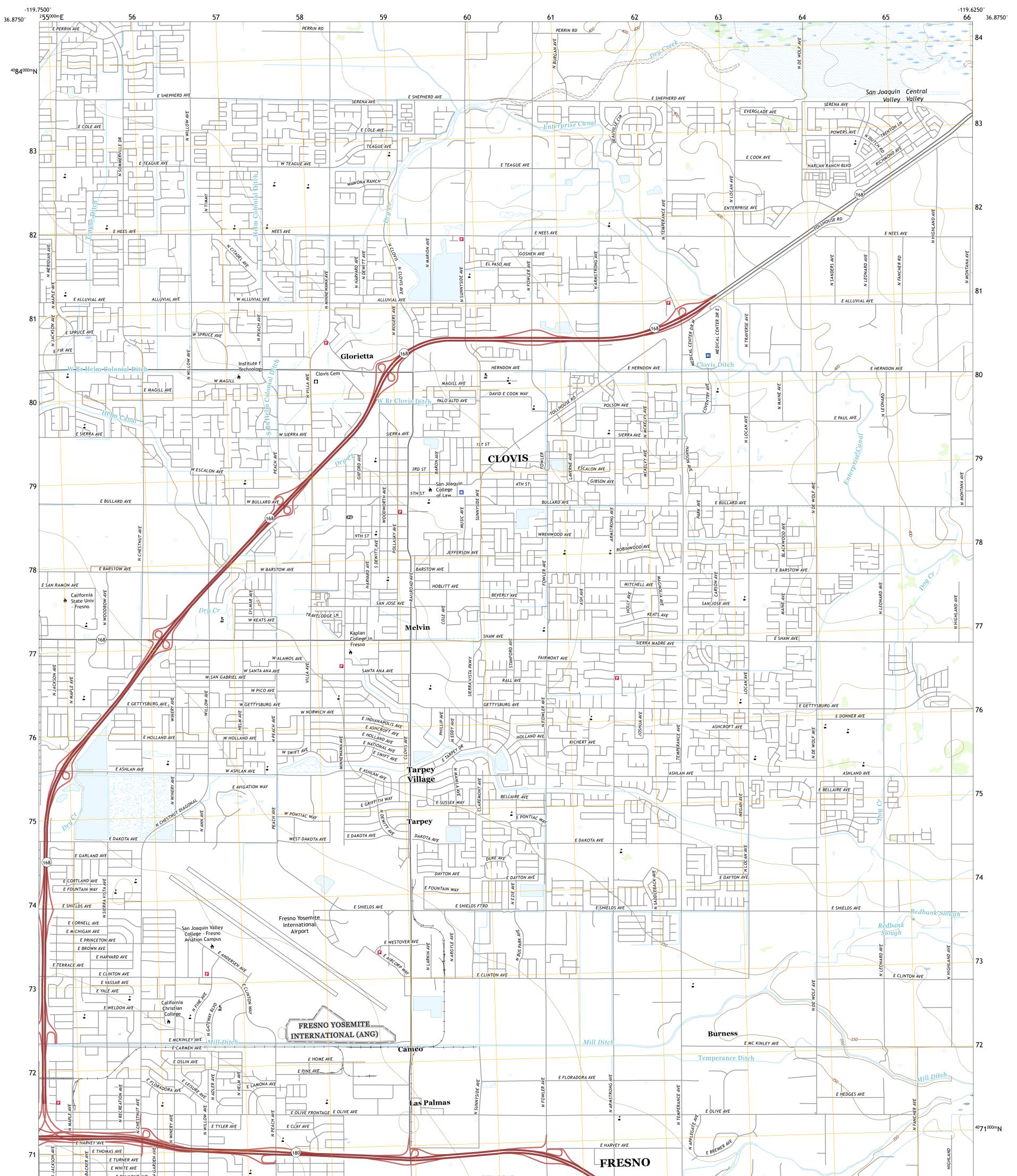


U.S. DEPARTMENT OF THE INTERIOR U.S. GEOLOGICAL SURVEY



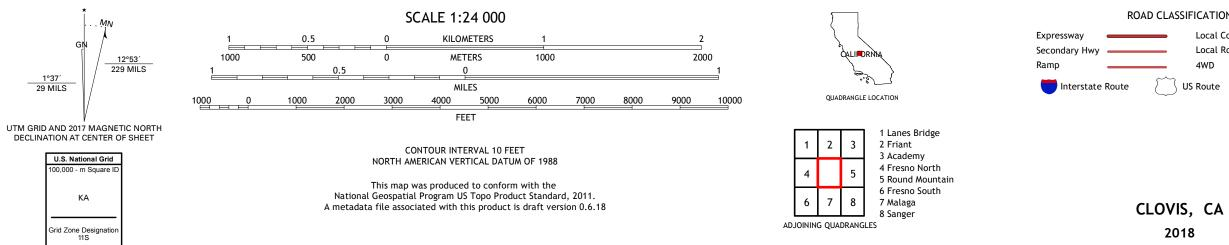






Produced by the United States Geological Survey North American Datum of 1983 (NAD83) World Geodetic System of 1984 (WGS84). Projection and 1 000-meter grid:Universal Transverse Mercator, Zone 11S This map is not a legal document. Boundaries may be generalized for this map scale. Private lands within government reservations may not be shown. Obtain permission before entering private lands.

Imagery... Roads..... ...NAIP, June 2016 - October 2016 U.S. Census Bureau, 2016GNIS, 1981 - 2018 Names.... Hydrography..... ..National Hydrography Dataset, 2006 - 2018 Contours..... Boundaries.....National Elevation Dataset, 2008Nultiple sources; see metadata file 2016 - 2017 Public Land Survey System.....BLM, 2018 ...FWS Wetlands..... National Wetlands Inventory 1984



ROAD CLASSIFICATION

Local Connector
Local Road
4WD
US Route
US Route
State Route

NSN. 7 6 4 3 0 1 6 3 5 5 9 7 8 NGA REF NO. US GS X 2 4 K 9 2 8 6