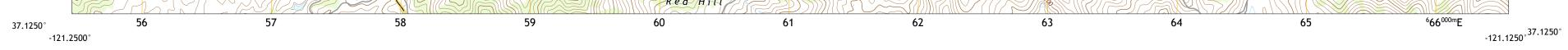




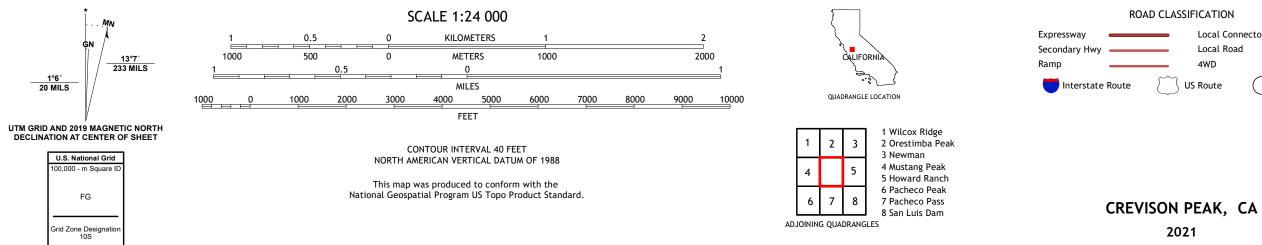
CREVISON PEAK QUADRANGLE CALIFORNIA 7.5-MINUTE SERIES

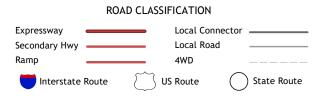




Produced by the United States Geological Survey North American Datum of 1983 (NAD83) World Geodetic System of 1984 (WGS84). Projection and 1 000-meter grid:Universal Transverse Mercator, Zone 10S This map is not a legal document. Boundaries may be generalized for this map scale. Private lands within government reservations may not be shown. Obtain permission before entering private lands.

Imagery......NAIP, June 2020 - June 2020 Roads......GNIS, 1981 - 2021 Names......GNIS, 1981 - 2021 Hydrography......GNIS, 1981 - 2021 Contours.....National Hydrography Dataset, 2000 - 2021 Contours.....National Elevation Dataset, 2021 Boundaries.....Multiple sources; see metadata file 2019 - 2021 Public Land Survey System......BLM, 2020 Wetlands......BLM, 2020





2021

