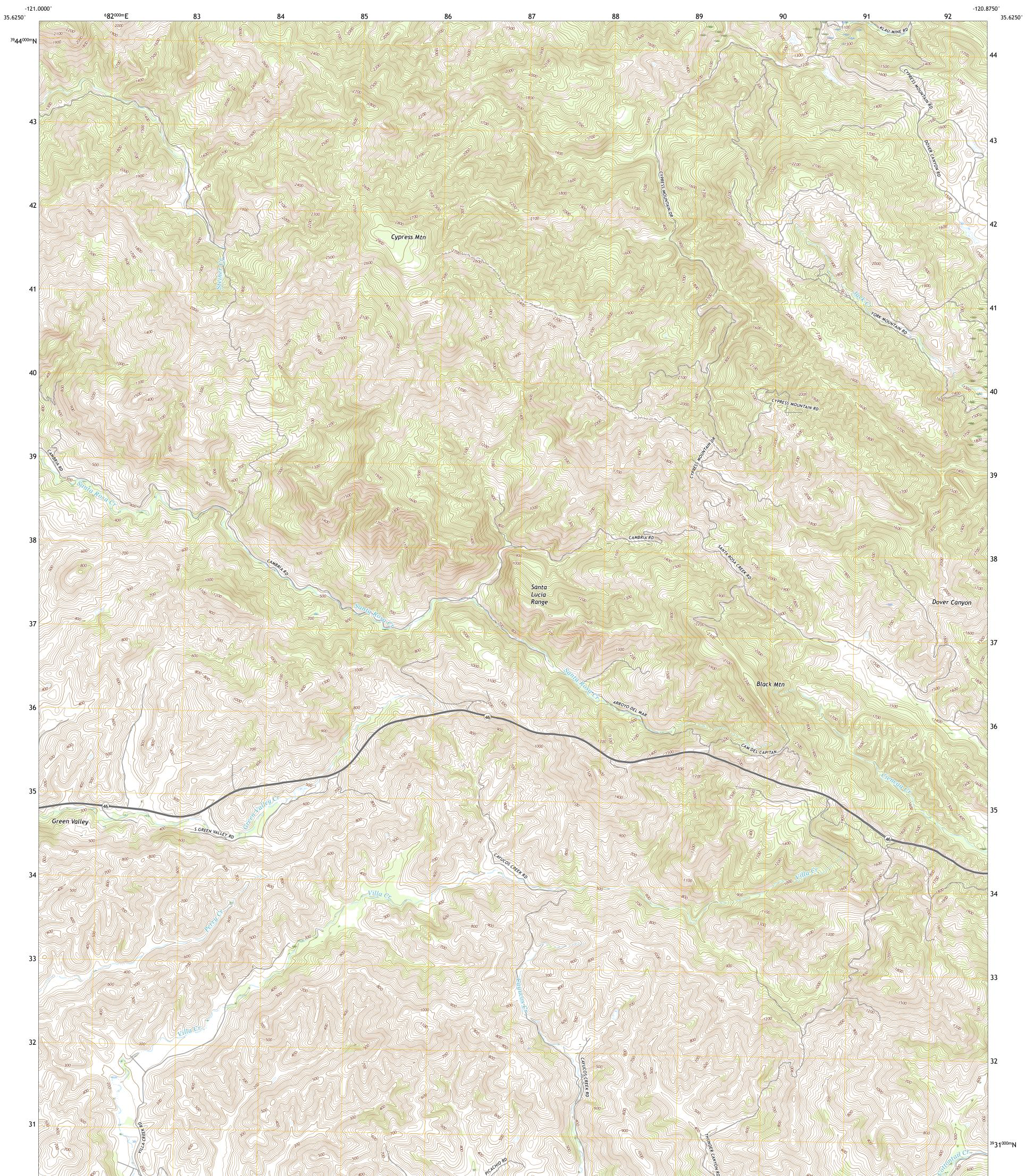



U.S. DEPARTMENT OF THE INTERIOR U.S. GEOLOGICAL SURVEY



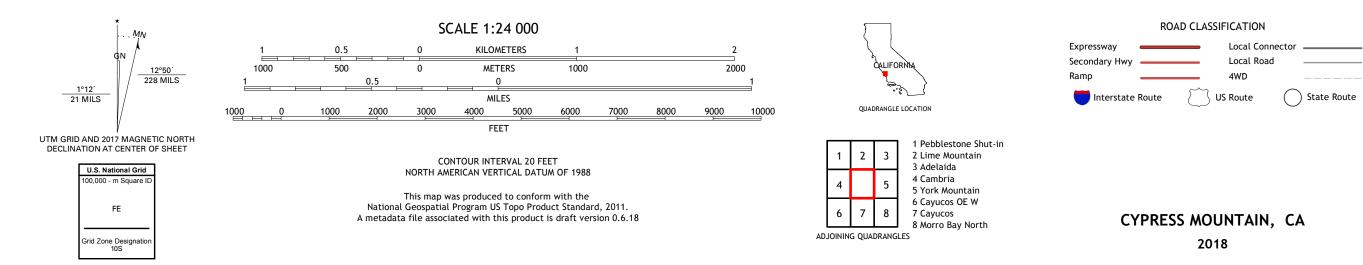
CYPRESS MOUNTAIN QUADRANGLE CALIFORNIA - SAN LUIS OBISPO COUNTY 7.5-MINUTE SERIES





Produced by the United States Geological Survey North American Datum of 1983 (NAD83) World Geodetic System of 1984 (WGS84). Projection and 1 000-meter grid:Universal Transverse Mercator, Zone 10S This map is not a legal document. Boundaries may be generalized for this map scale. Private lands within government reservations may not be shown. Obtain permission before entering private lands.

Imagery......NAIP, May 2016 - October 2016 Roads......ORIS, 1981 - 2017 Names......GNIS, 1981 - 2017 Hydrography......National Hydrography Dataset, 2001 - 2018 Contours.....National Elevation Dataset, 2008 Boundaries.....Multiple sources; see metadata file 2016 - 2017 Public Land Survey System......BLM, 2018 Wetlands......BLM, 2005



## NSN. 7 6 4 3 0 1 6 3 5 6 0 8 2 NGA REF NO. US GSX24 K 1 1 1 5 7