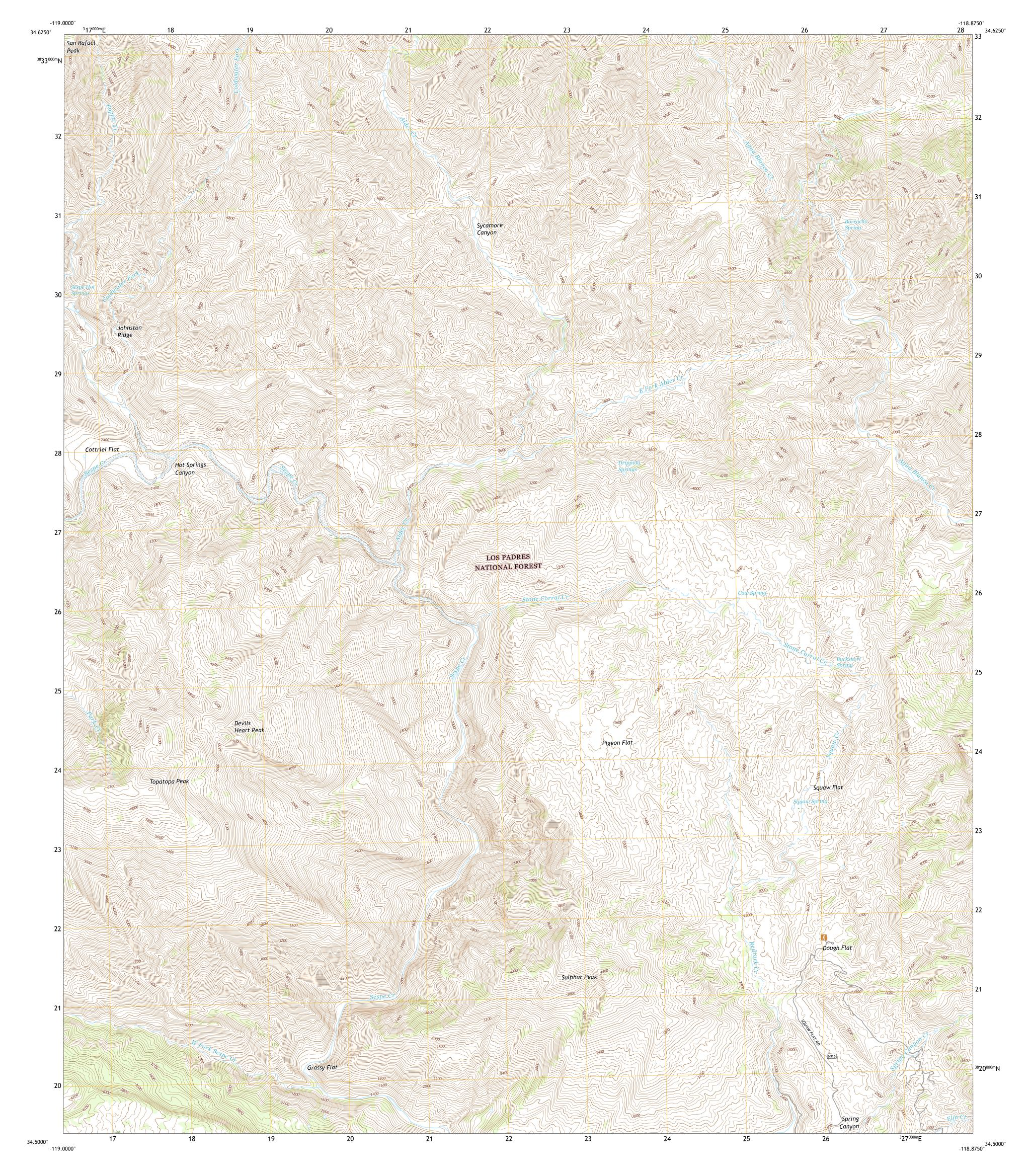


U.S. DEPARTMENT OF THE INTERIOR U.S. GEOLOGICAL SURVEY



USEST SEPARCE USEST SEPARCE

DEVILS HEART PEAK QUADRANGLE CALIFORNIA - VENTURA COUNTY 7.5-MINUTE SERIES



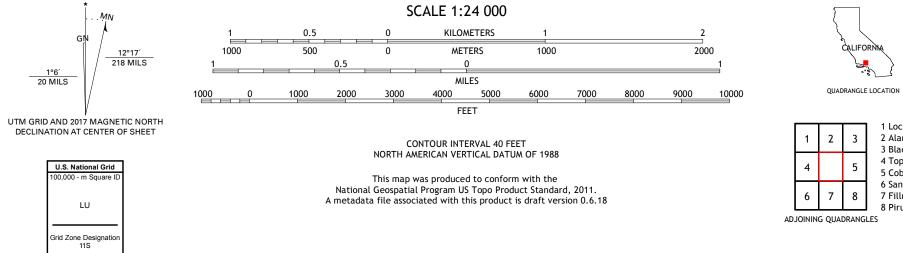
Produced by the United States Geological Survey North American Datum of 1983 (NAD83) World Geodetic System of 1984 (WGS84). Projection and 1 000-meter grid:Universal Transverse Mercator, Zone 11S This map is not a legal document. Boundaries may be generalized for this map scale. Private lands within government reservations may not be shown. Obtain permission before entering private lands.

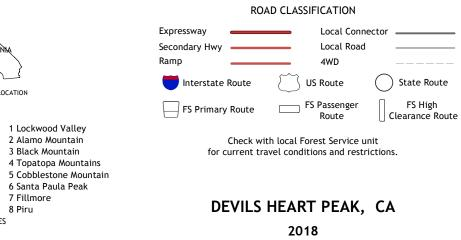
Imagery......NAIP, July 2016 - October 2016 Roads......U.S. Census Bureau, 2018 Roads within US Forest Service Lands.......FSTopo Data with limited Forest Service updates, 2018 Names......GNIS, 1981 - 2017 Hydrography......GNIS, 1981 - 2017 Hydrography.....National Hydrography Dataset, 2001 - 2018 Contours.....Nultiple sources; see metadata file 2015 Public Land Survey System.......BLM, 2018 Wetlands......FWS National Wetlands Inventory 1976 - 2002

GŅ

LU

1°6′ 20 MILS





7 Fillmore

8 Piru

NSN. 7643016356136 NGA REF NO. USGSX24K12097