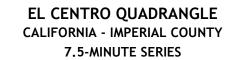
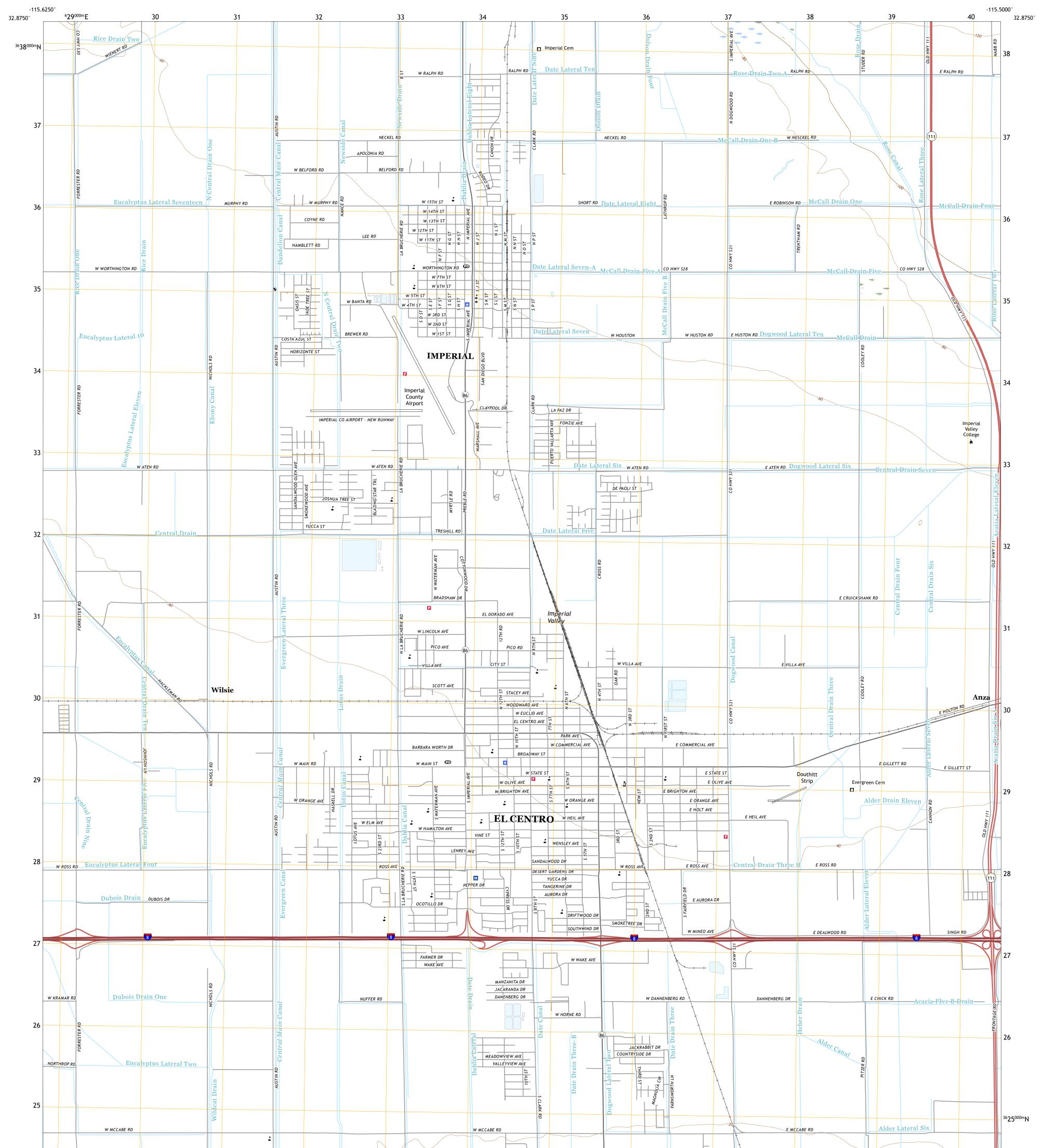


U.S. DEPARTMENT OF THE INTERIOR U.S. GEOLOGICAL SURVEY



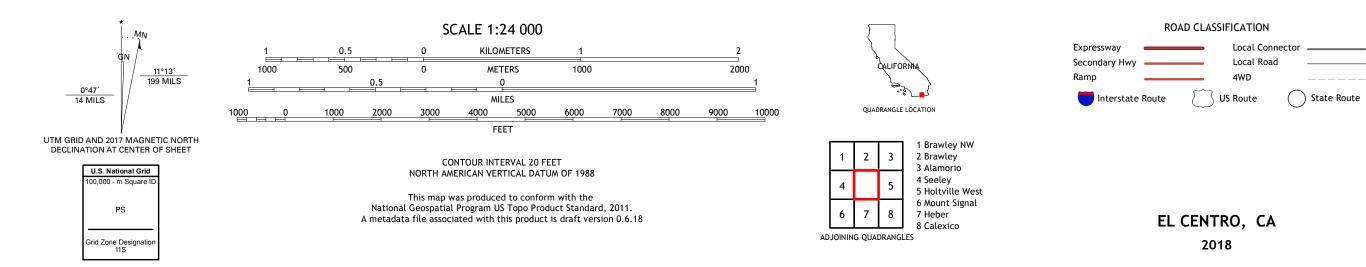






Produced by the United States Geological Survey North American Datum of 1983 (NAD83) World Geodetic System of 1984 (WGS84). Projection and 1 000-meter grid:Universal Transverse Mercator, Zone 11S This map is not a legal document. Boundaries may be generalized for this map scale. Private lands within government reservations may not be shown. Obtain permission before entering private lands.

Imagery... Roads..... ...NAIP, April 2016 - October 2016 U.S. Census Bureau, 2016GNIS, 1981 - 2018 Names.... Dataset, 2002 Hydrography..... ..National Hydrography Contours..... Boundaries.....National Elevation Dataset, 2006Nultiple sources; see metadata file 2016 - 2017 Public Land Survey System..... ...BLM, 2018 ...FWS Wetlands..... National Wetlands Inventory 2012



NSN. 7 6 4 3 0 1 6 3 5 6 2 5 0 NGA REF NO. US GSX 2 4 K 1 3 7 9 1