
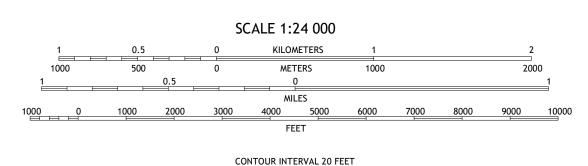


-115.6250°



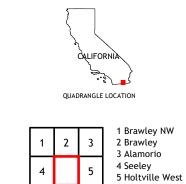
Grid Zone Designati 11S



NORTH AMERICAN VERTICAL DATUM OF 1988

This map was produced to conform with the

National Geospatial Program US Topo Product Standard.



ADJOINING QUADRANGLES

6 Mount Signal

7 Heber

8 Calexico

