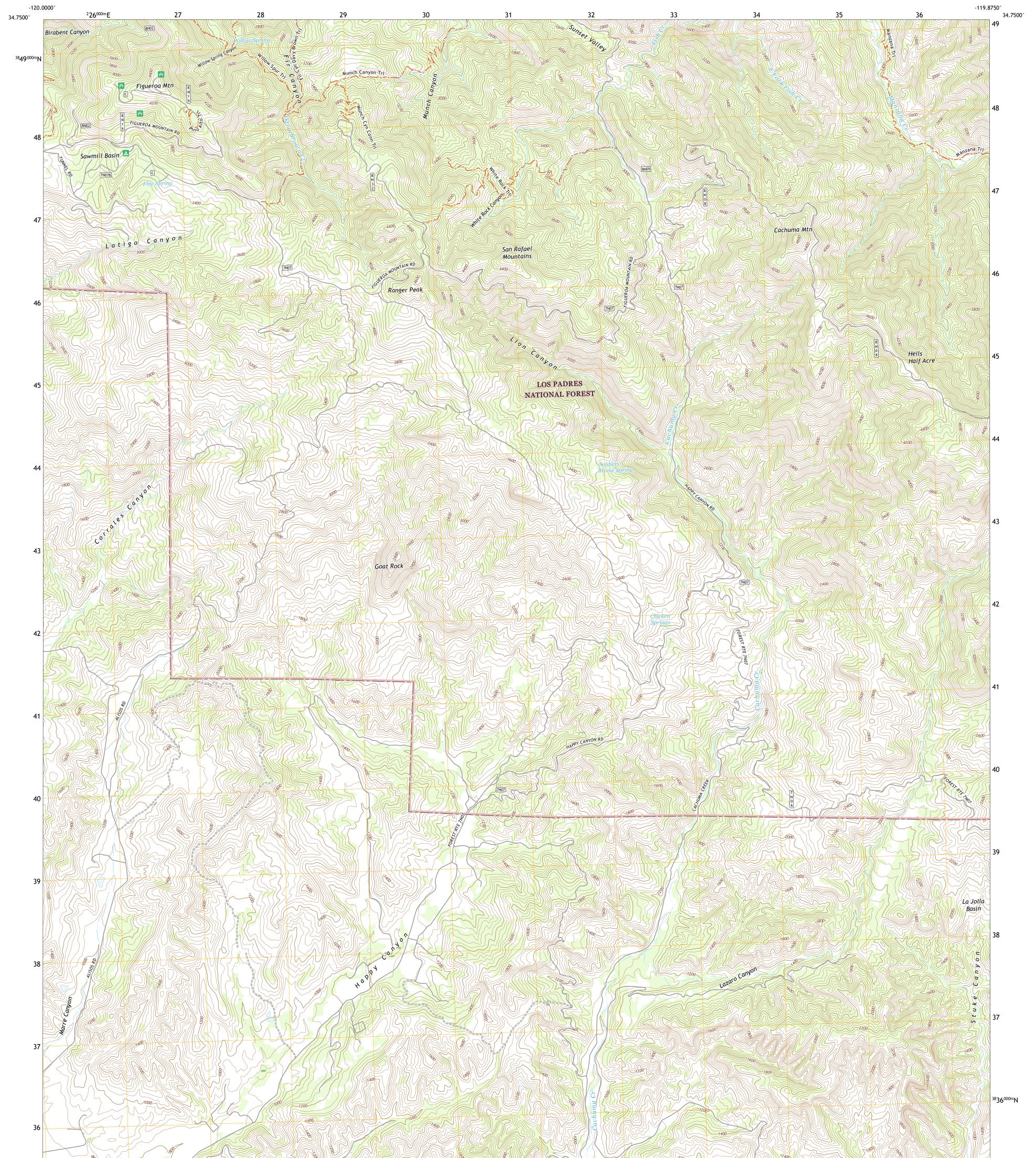




TENTEST SPRACE

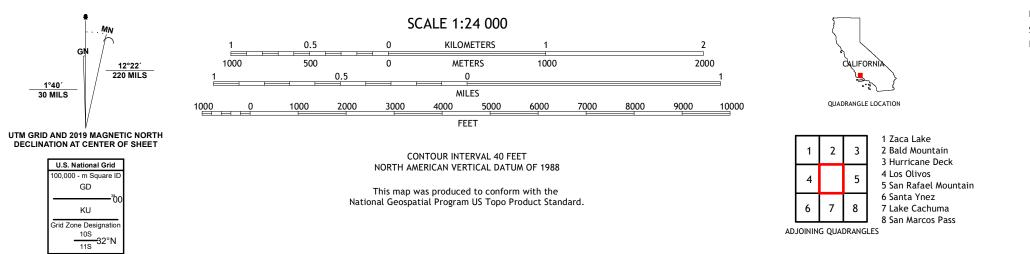
FIGUEROA MOUNTAIN QUADRANGLE CALIFORNIA - SANTA BARBARA COUNTY 7.5-MINUTE SERIES



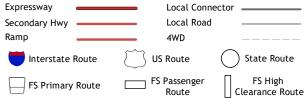


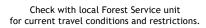
Produced by the United States Geological Survey North American Datum of 1983 (NAD83) World Geodetic System of 1984 (WGS84). Projection and 1 000-meter grid:Universal Transverse Mercator, Zone 115 This map is not a legal document. Boundaries may be generalized for this map scale. Private lands within government reservations may not be shown. Obtain permission before entering private lands.

Imagery......NAIP, May 2020 - May 2020 Roads......U.S. Census Bureau, 2016 - 2018 Roads within US Forest Service Lands.......FSTopo Data with limited Forest Service updates, 2018 - 2018 Names.......GNIS, 1981 - 2021 Hydrography......National Hydrography Dataset, 2001 - 2021 Contours......Nultiple sources; see metadata file 2017 - 2021 Public Land Survey System.......BLM, 2020 Wetlands......FWS National Wetlands Inventory 1976 - 2010









FIGUEROA MOUNTAIN, CA

2022