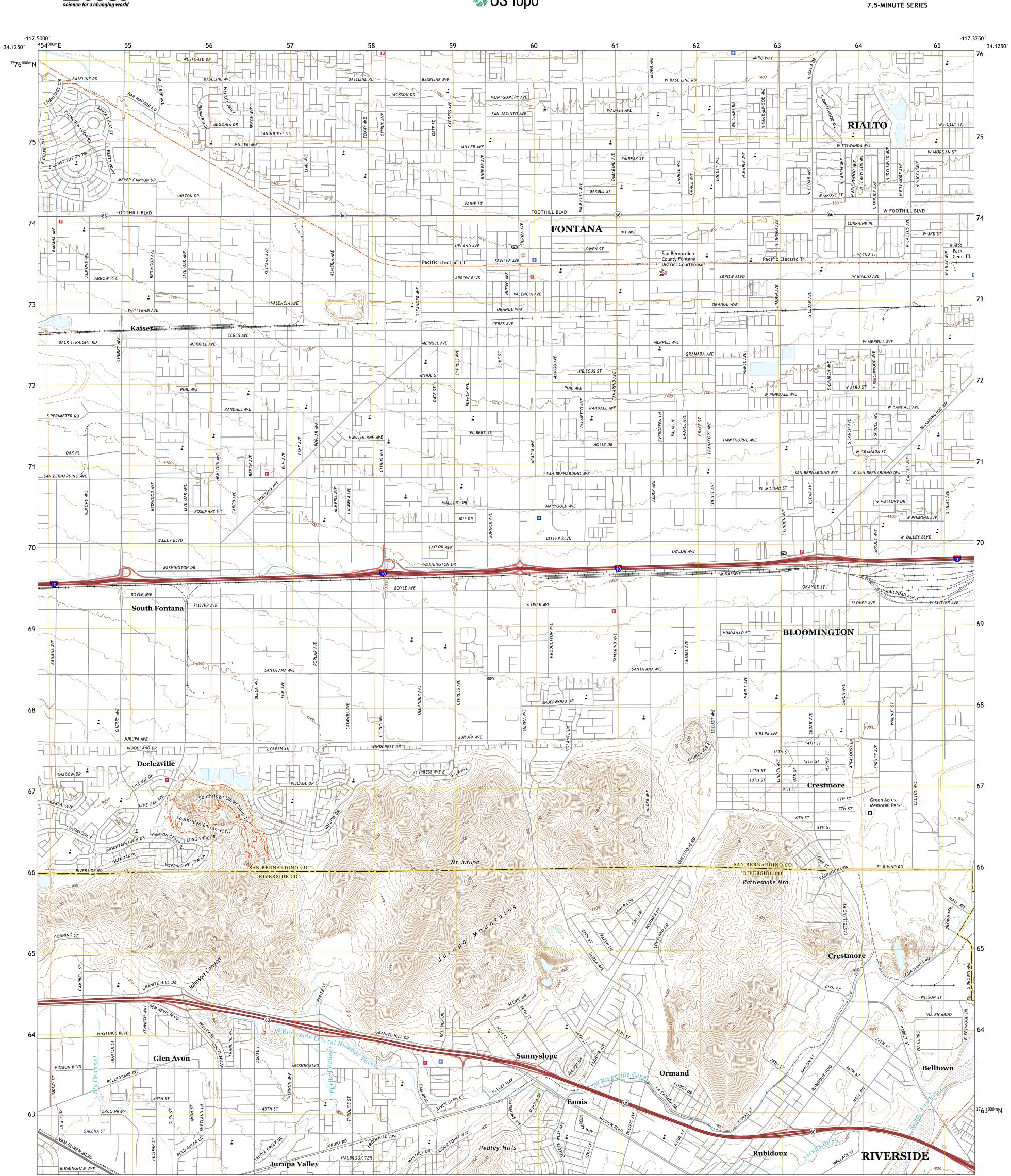


U.S. GEOLOGICAL SURVEY



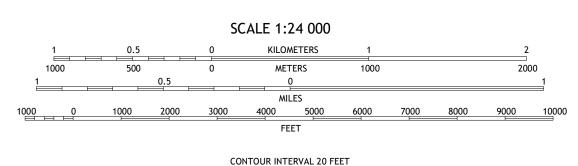


34.0000°

-117.5000°



Grid Zone Designati 11S



NORTH AMERICAN VERTICAL DATUM OF 1988

This map was produced to conform with the

National Geospatial Program US Topo Product Standard.



ADJOINING QUADRANGLES

5 San Bernardino South

6 Corona North

7 Riverside West

8 Riverside East



465000mE

-117.3750° 34.0000°