


33.2500°

-115.7500°



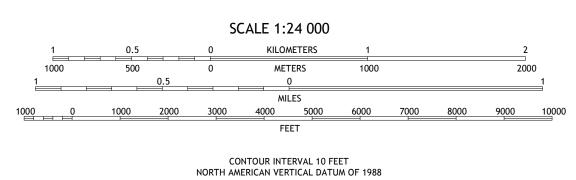
PS

Grid Zone Designation

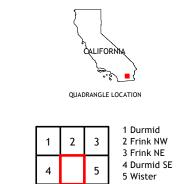
20

21

19



This map was produced to conform with the National Geospatial Program US Topo Product Standard, 2011. A metadata file associated with this product is draft version 0.6.18



ADJOINING QUADRANGLES

24

25

6 Kane Spring NE 7 Obsidian Butte 8 Niland



27

⁶28^{000m}E -115.6250° 33.2500°