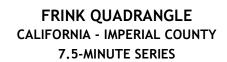
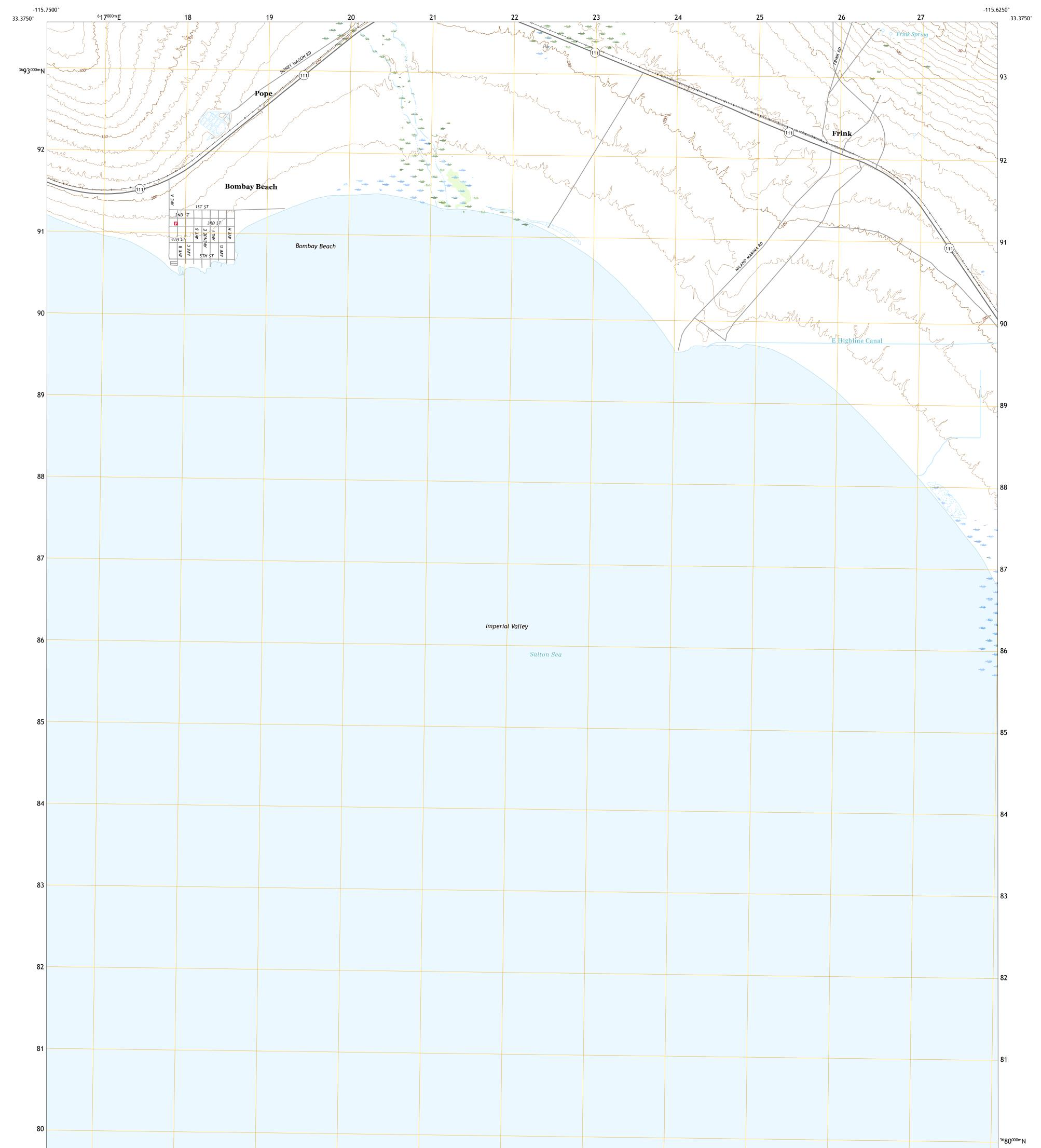
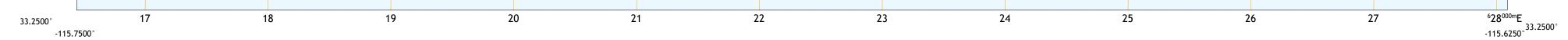


U.S. DEPARTMENT OF THE INTERIOR U.S. GEOLOGICAL SURVEY



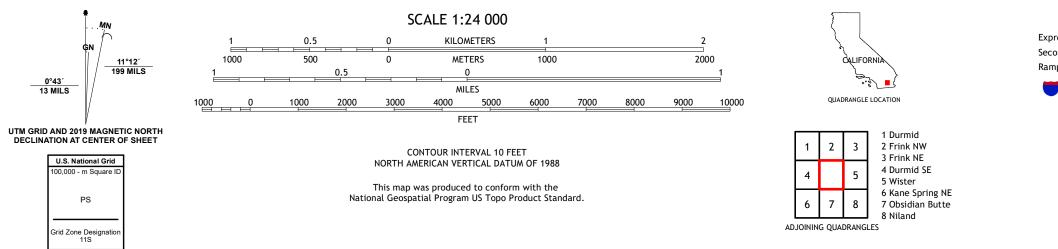






Produced by the United States Geological Survey North American Datum of 1983 (NAD83) World Geodetic System of 1984 (WGS84). Projection and 1 000-meter grid:Universal Transverse Mercator, Zone 11S This map is not a legal document. Boundaries may be generalized for this map scale. Private lands within government reservations may not be shown. Obtain permission before entering private lands.

Imagery......NAIP, May 2020 - May 2020 Roads......OKAIP, May 2020 - May 2020 Roads......GNIS, 1981 - 2021 Hydrography......GNIS, 1981 - 2021 Hydrography......Sational Hydrography Dataset, 2002 - 2020 Contours.....National Elevation Dataset, 2005 Boundaries......Multiple sources; see metadata file 2019 - 2021 Public Land Survey System......BLM, 2020 Wetlands......BLM, 2012





FRINK, CA

2021

