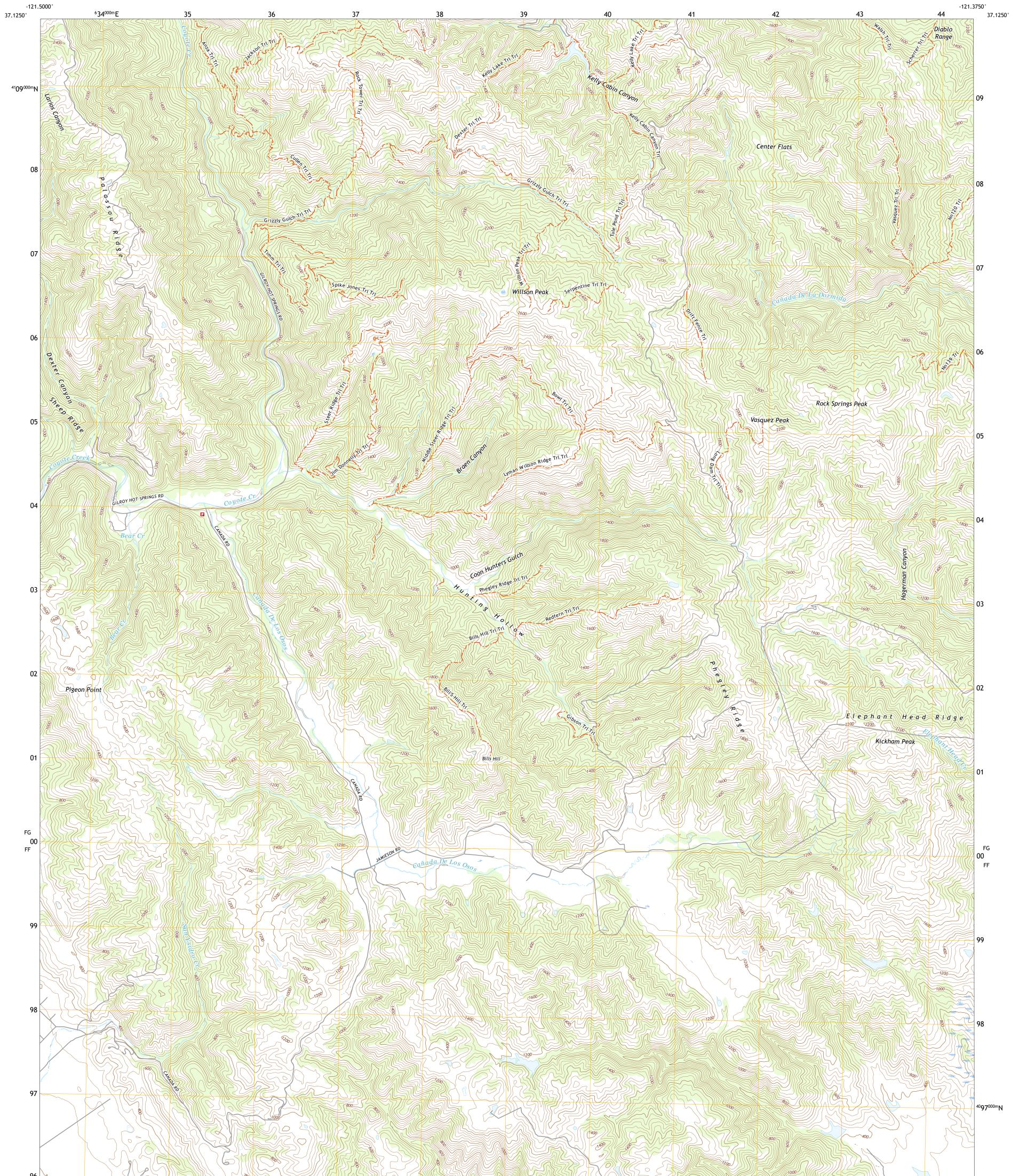
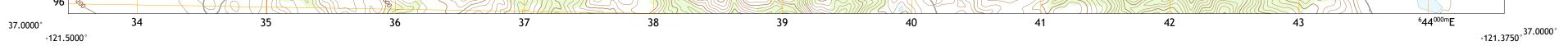




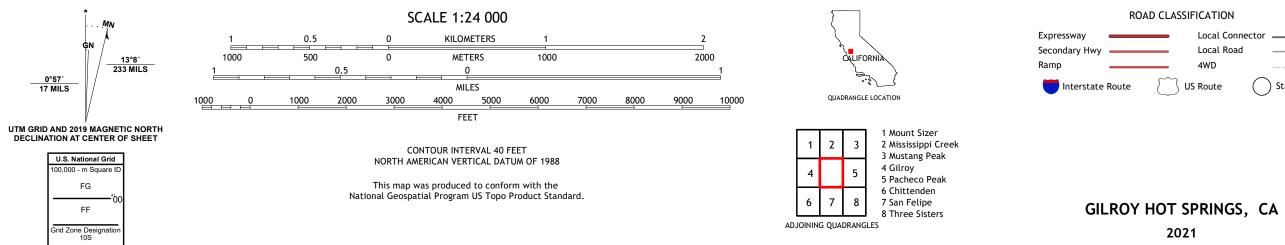
GILROY HOT SPRINGS QUADRANGLE CALIFORNIA - SANTA CLARA COUNTY 7.5-MINUTE SERIES





**Produced by the United States Geological Survey** North American Datum of 1983 (NAD83) World Geodetic System of 1984 (WGS84). Projection and 1 000-meter grid:Universal Transverse Mercator, Zone 10S This map is not a legal document. Boundaries may be generalized for this map scale. Private lands within government reservations may not be shown. Obtain permission before entering private lands.

Imagery......NAIP, May 2020 - May 2020 Roads......ONAIP, May 2020 - May 2020 Roads......ONIS, 1981 - 2021 Hydrography......GNIS, 1981 - 2021 Hydrography......Autional Hydrography Dataset, 2001 - 2020 Contours.....National Elevation Dataset, 2021 Boundaries.....Multiple sources; see metadata file 2019 - 2021 Public Land Survey System......BLM, 2020 Wetlands......BLM, 2020





2021

