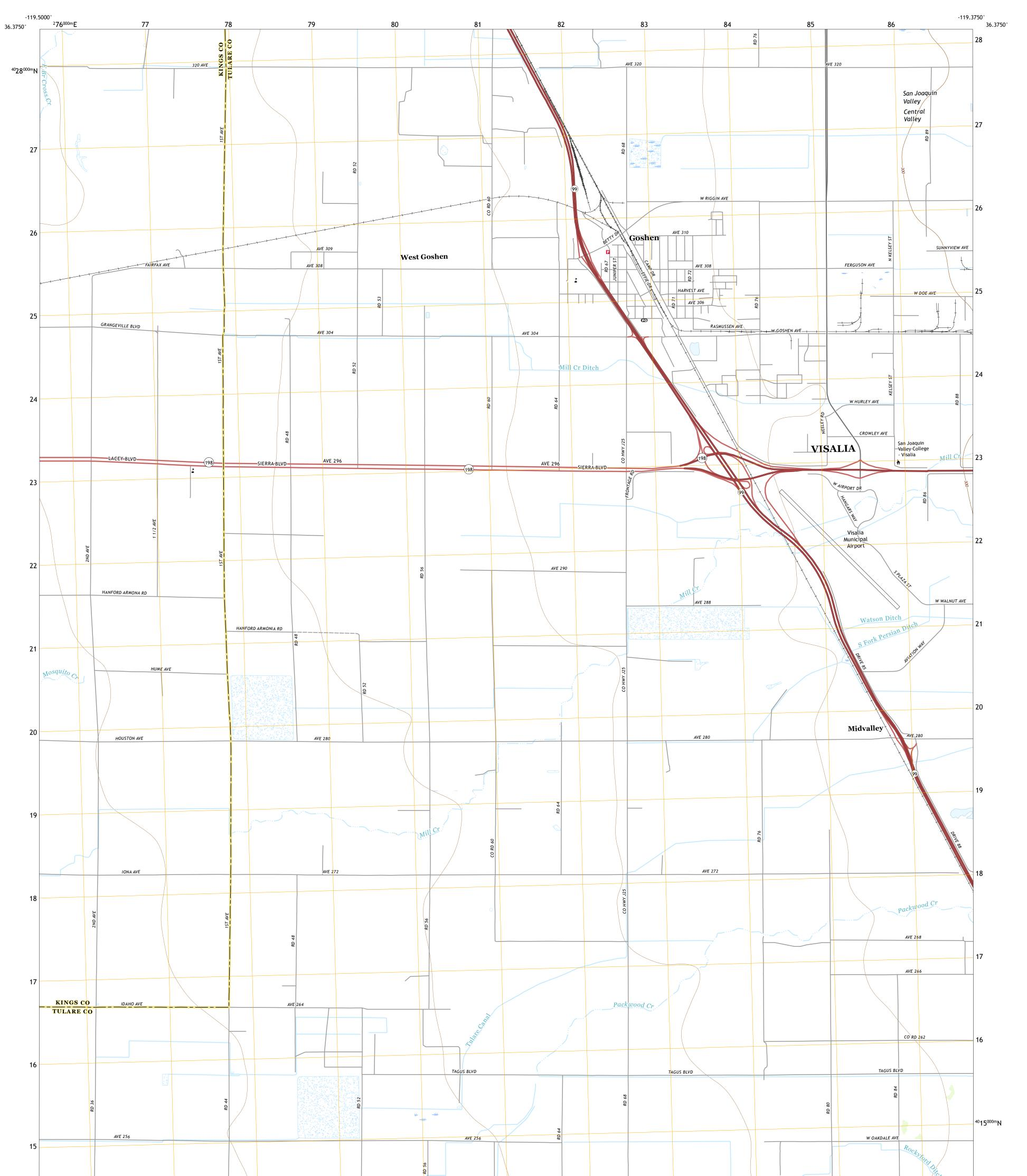
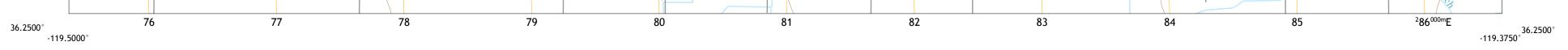




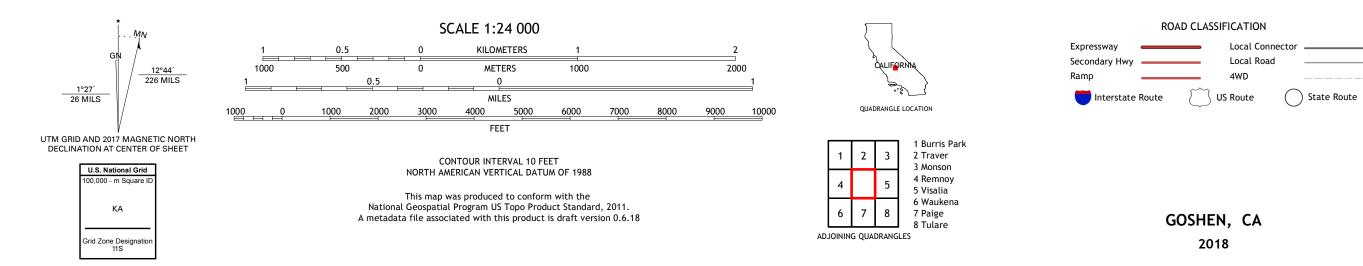
GOSHEN QUADRANGLE CALIFORNIA 7.5-MINUTE SERIES





Produced by the United States Geological Survey North American Datum of 1983 (NAD83) World Geodetic System of 1984 (WGS84). Projection and 1 000-meter grid:Universal Transverse Mercator, Zone 11S This map is not a legal document. Boundaries may be generalized for this map scale. Private lands within government reservations may not be shown. Obtain permission before entering private lands.

Imagery.... Roads..... Names..... ......NAIP, June 2016 - October 2016 U.S. Census Bureau, 2016 .....GNIS, 1981 - 2018 



## NSN. 76430163524K17825 NGA REF NO. USGSX24K17825