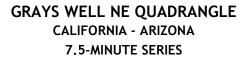



U.S. DEPARTMENT OF THE INTERIOR U.S. GEOLOGICAL SURVEY








Produced by the United States Geological Survey North American Datum of 1983 (NAD83) World Geodetic System of 1984 (WGS84). Projection and 1 000-meter grid:Universal Transverse Mercator, Zone 11S This map is not a legal document. Boundaries may be generalized for this map scale. Private lands within government reservations may not be shown. Obtain permission before entering private lands.

Imagery......NAIP, July 2015 - October 2016Roads......U.S. Census Bureau, 2016 - 2018Names......GNIS, Not AvailableHydrography.....National Hydrography Dataset, 2002 - 2016Contours.....National Elevation Dataset, 2002 - 2012Boundaries.....Multiple sources; see metadata file 2016 - 2017Public Land Survey System......BLM, 2017 - 2018Wetlands......FWS National Wetlands Inventory 1981 - 2012



NSN. 7643016356459 NGA REF NO. US GS X 24 K 18259