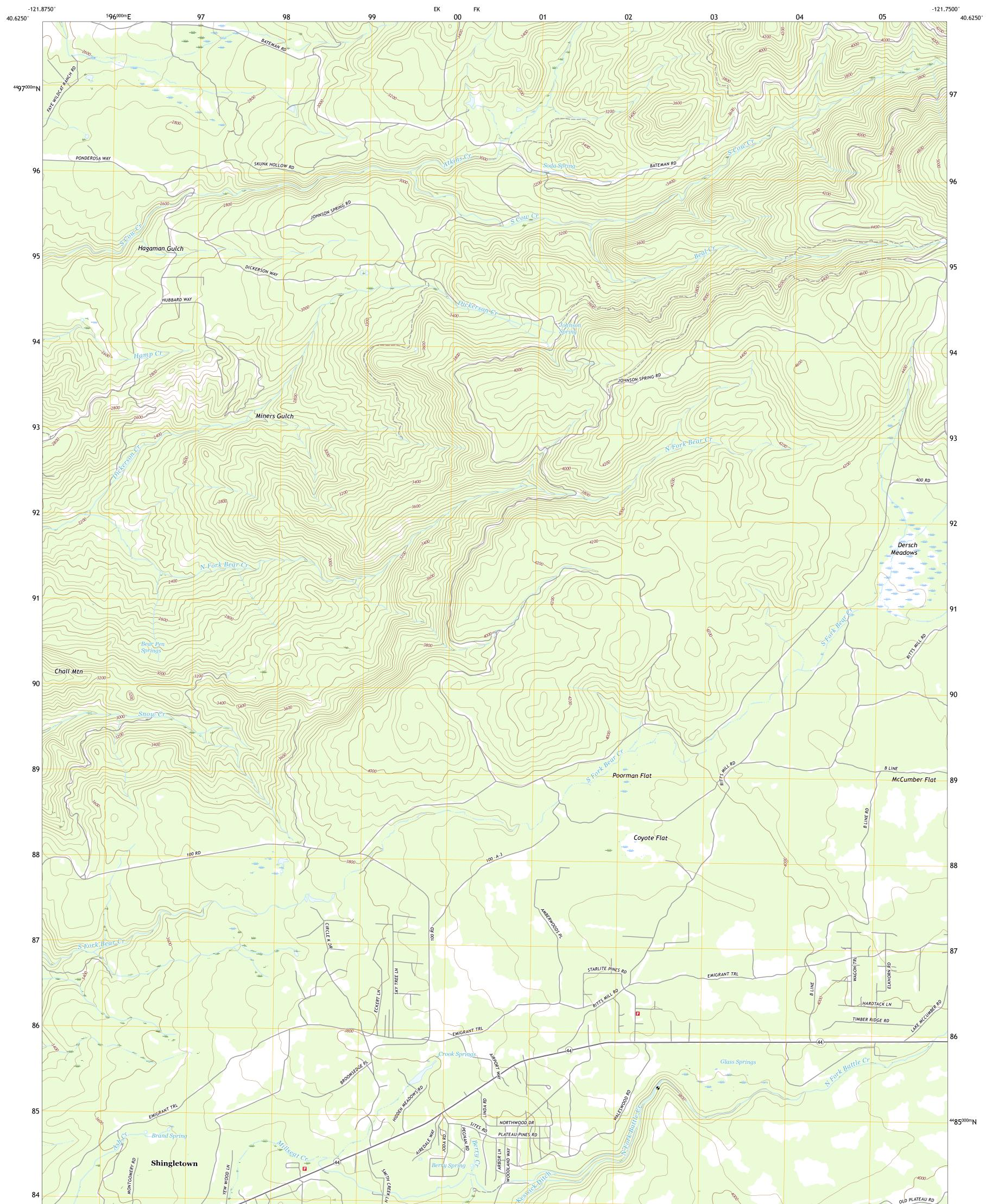



U.S. DEPARTMENT OF THE INTERIOR U.S. GEOLOGICAL SURVEY



HAGAMAN GULCH QUADRANGLE CALIFORNIA - SHASTA COUNTY 7.5-MINUTE SERIES





Produced by the United States Geological Survey North American Datum of 1983 (NAD83) World Geodetic System of 1984 (WGS84). Projection and 1 000-meter grid:Universal Transverse Mercator, Zone 10T This map is not a legal document. Boundaries may be generalized for this map scale. Private lands within government reservations may not be shown. Obtain permission before entering private lands.

Imagery.... Roads..... Names.....NAIP, July 2016 - October 2016 U.S. Census Bureau, 2016GNIS, 1981 - 2017

 National
 Hydrography
 Dataset, 2003 - 2016

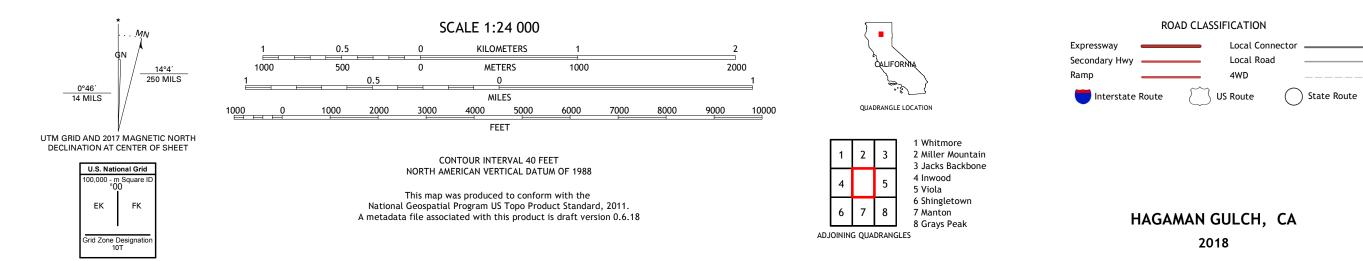
 Contours
 National
 Elevation
 Dataset, 1999

 Boundaries
 Multiple sources; see metadata file 2016 - 2017

 Public
 Land
 Survey
 System

 Wetlands
 FWS
 National
 Wetlands
 Inventory

 1981



NSN. 7643016356492 NGA REF NO. US GSX24K18885
