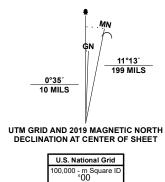




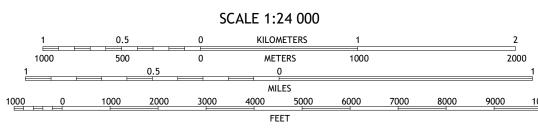
Produced by the United States Geological Survey



NS

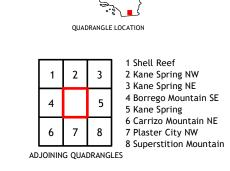
Grid Zone Designati 11S

PS



CONTOUR INTERVAL 10 FEET NORTH AMERICAN VERTICAL DATUM OF 1988

This map was produced to conform with the National Geospatial Program US Topo Product Standard.



State Route

ROAD CLASSIFICATION