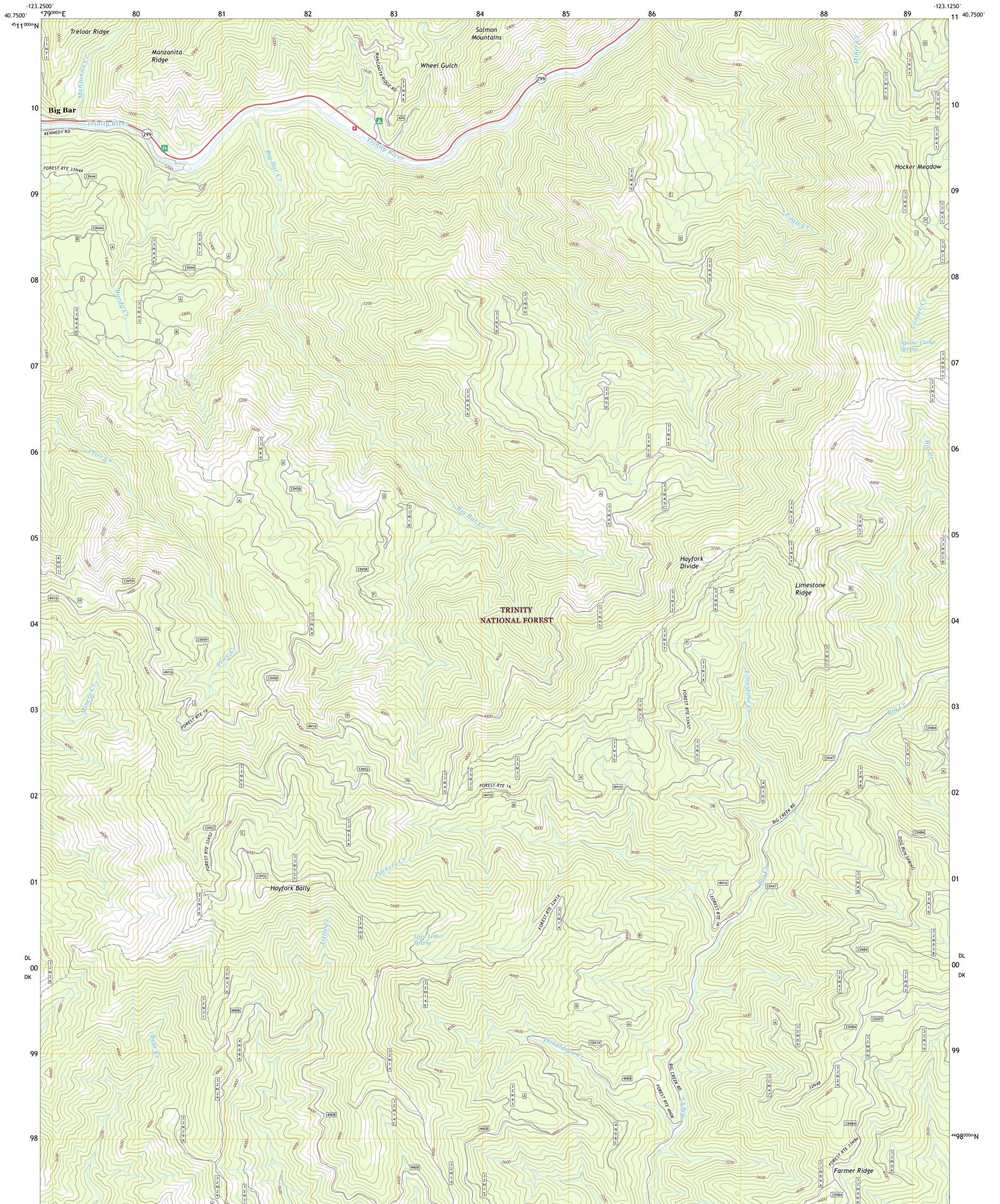


The National Map US Topo

UTS STREET


HAYFORK BALLY QUADRANGLE CALIFORNIA - TRINITY COUNTY 7.5-MINUTE SERIES

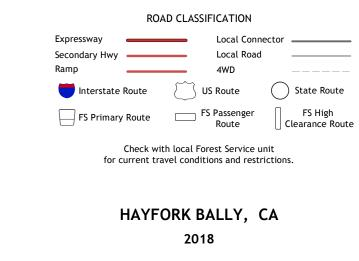




Produced by the United States Geological Survey North American Datum of 1983 (NAD83) World Geodetic System of 1984 (WGS84). Projection and 1 000-meter grid:Universal Transverse Mercator, Zone 10T This map is not a legal document. Boundaries may be generalized for this map scale. Private lands within government reservations may not be shown. Obtain permission before entering private lands.

Imagery......NAIP, August 2016 - October 2016 Roads......U.S. Census Bureau, 2018 Roads within US Forest Service Lands......FSTopo Data with limited Forest Service updates, 2018 Names......GNIS, 1981 - 2016 Hydrography......Sational Hydrography Dataset, 2003 - 2017 Contours.....National Elevation Dataset, 2000 Boundaries.....Multiple sources; see metadata file 2015 Public Land Survey System.......BLM, 2018 Wetlands.....FWS National Wetlands Inventory 1972 - 1973





0.00

1 Del Loma

2 Helena

3 Dedrick 4 Big Bar

7 Hayfork

5 Junction City 6 Halfway Ridge

8 Hayfork Summit

NSN. 7 6 4 3 0 1 6 3 5 6 5 3 7 NGA REF NO. US GSX24 K 1 9 8 0 3