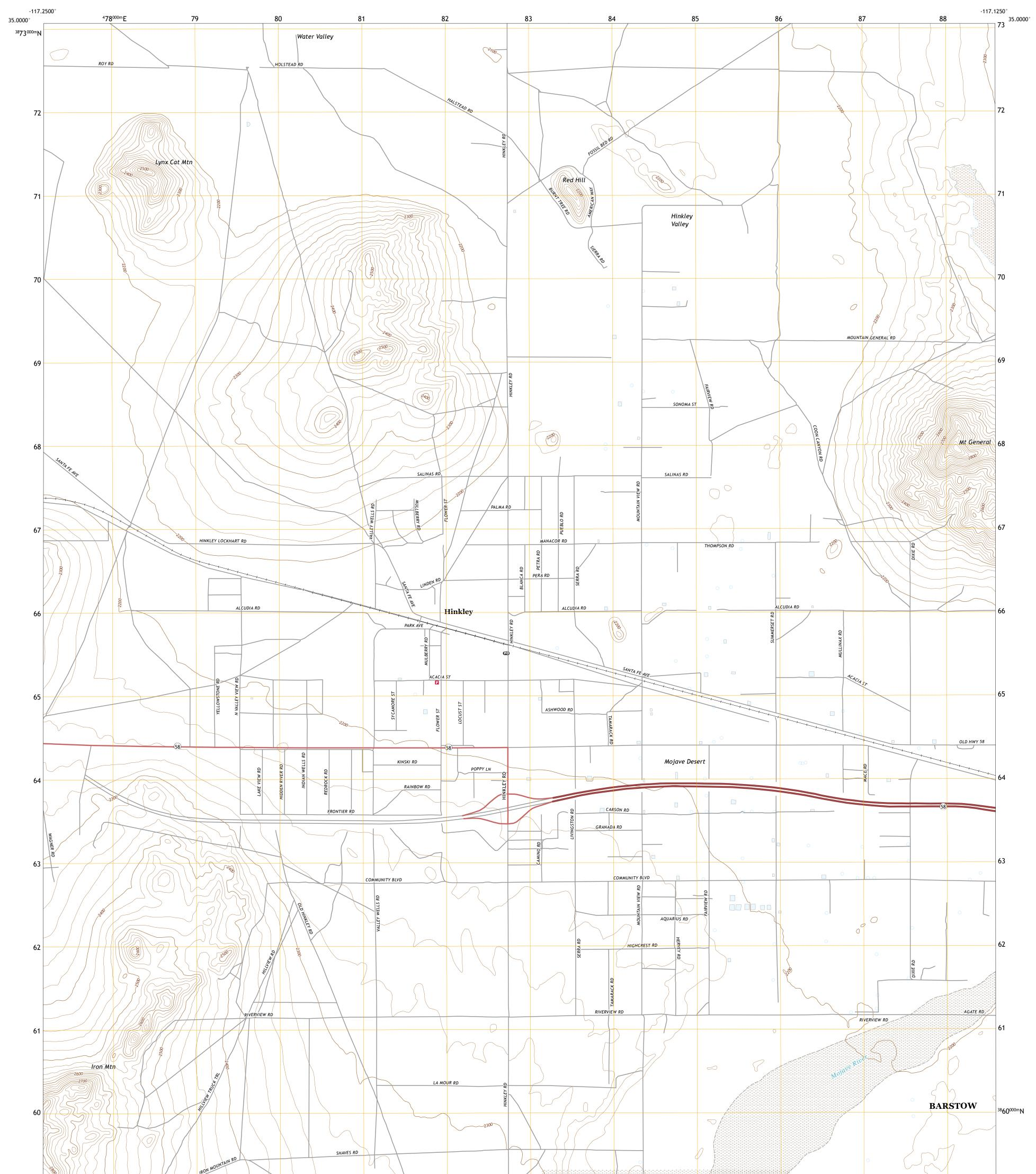





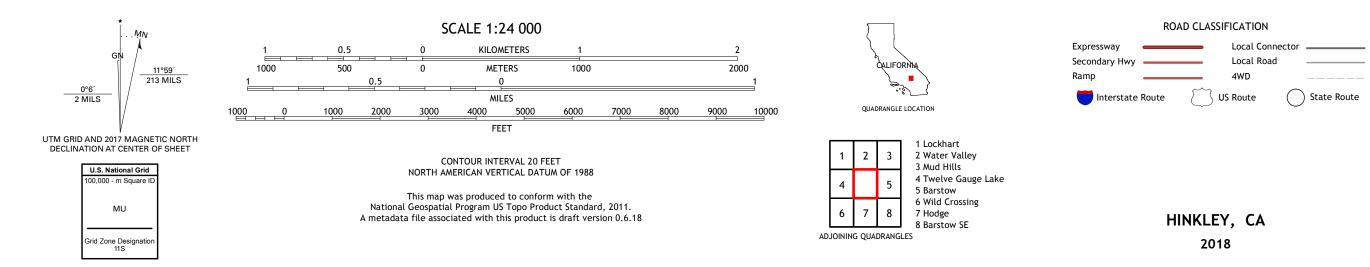
HINKLEY QUADRANGLE CALIFORNIA - SAN BERNARDINO COUNTY 7.5-MINUTE SERIES





Produced by the United States Geological Survey North American Datum of 1983 (NAD83) World Geodetic System of 1984 (WGS84). Projection and 1 000-meter grid:Universal Transverse Mercator, Zone 115 This map is not a legal document. Boundaries may be generalized for this map scale. Private lands within government reservations may not be shown. Obtain permission before entering private lands.

ImageryNAIP, May 2016 - October 2016RoadsU.S. Census Bureau, 2016NamesGNIS, 1981 - 2016HydrographyNational Hydrography Dataset, 2001 - 2005ContoursNational Elevation Dataset, 2006BoundariesMultiple sources; see metadata file 2016 - 2017Public Land Survey SystemBLM, 2018WetlandsInventory 2012



NSN. 7643016356568 NGA REF NO. US GS X 24 K 20543