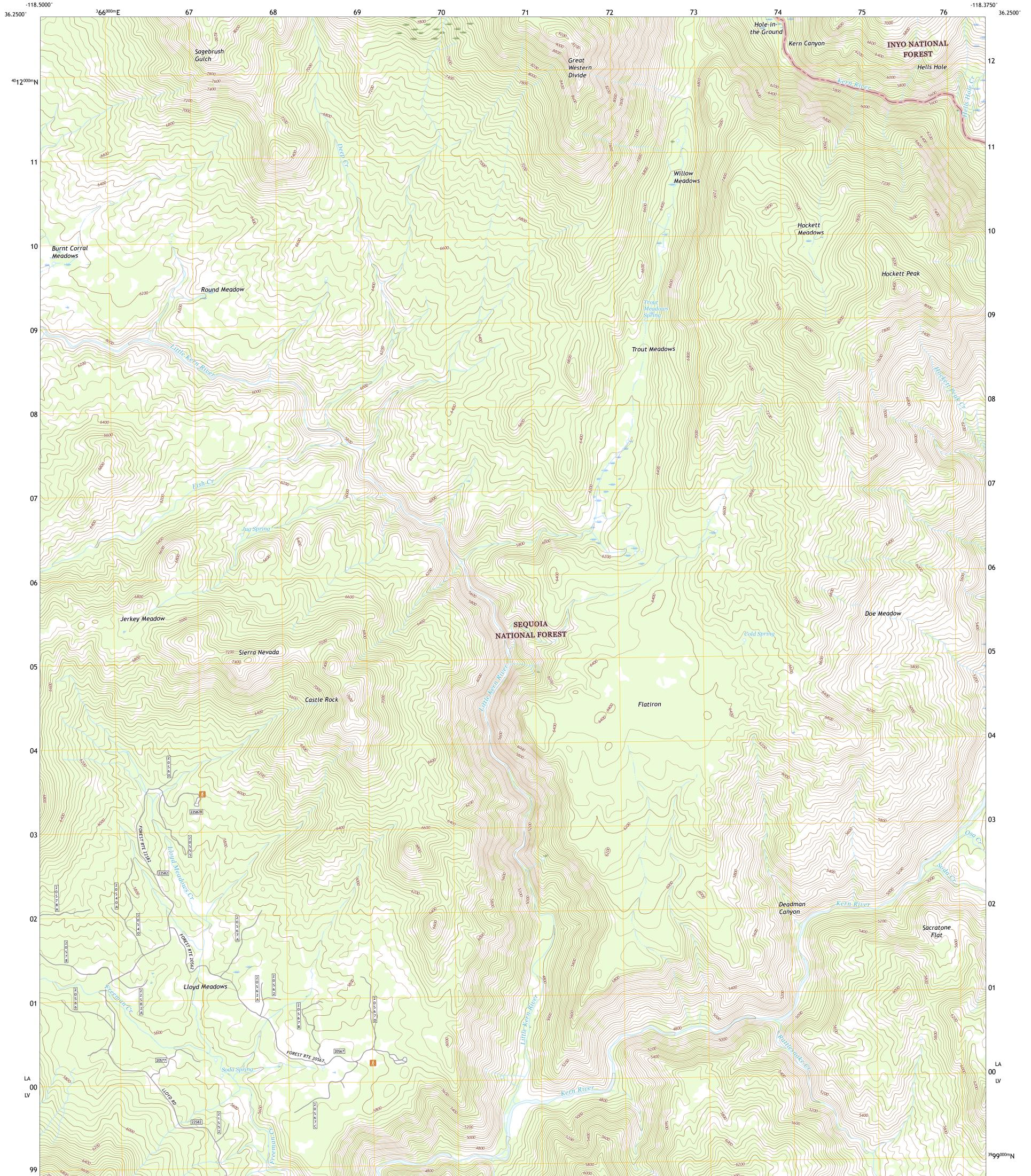





UTS STRIKE

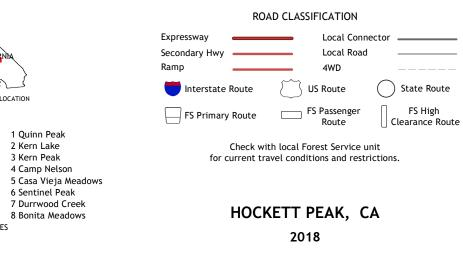
HOCKETT PEAK QUADRANGLE CALIFORNIA - TULARE COUNTY 7.5-MINUTE SERIES





Produced by the United States Geological Survey North American Datum of 1983 (NAD83) World Geodetic System of 1984 (WGS84). Projection and 1 000-meter grid:Universal Transverse Mercator, Zone 11S This map is not a legal document. Boundaries may be generalized for this map scale. Private lands within government reservations may not be shown. Obtain permission before entering private lands.





2 Kern Lake 3 Kern Peak

NSN. 7643016356571 NGA REF NO. US GSX24K20610