


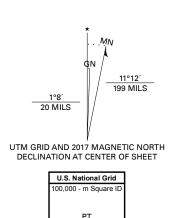
The National Map
US Topo



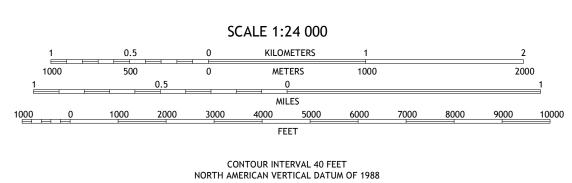
87

33.5000°

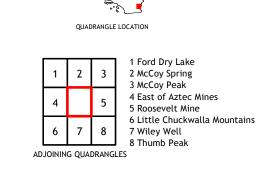
-115.0000°



Grid Zone Designatio 11S



This map was produced to conform with the National Geospatial Program US Topo Product Standard, 2011. A metadata file associated with this product is draft version 0.6.18



93



HOPKINS WELL, CA

2018

<sup>6</sup>97<sup>000m</sup>E

-114.8750° 33.5000°