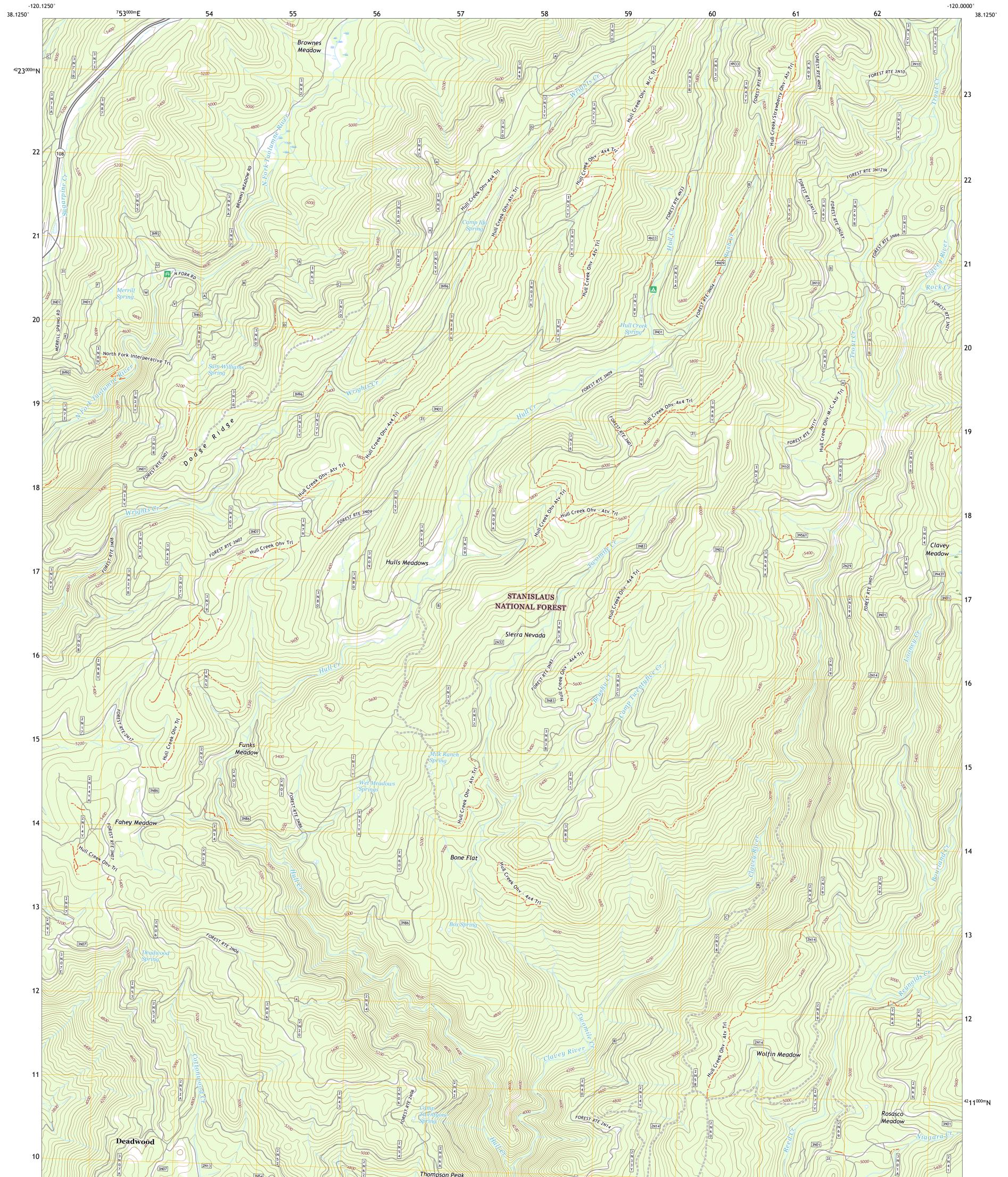



## U.S. DEPARTMENT OF THE INTERIOR U.S. GEOLOGICAL SURVEY



DUEST SERVICE

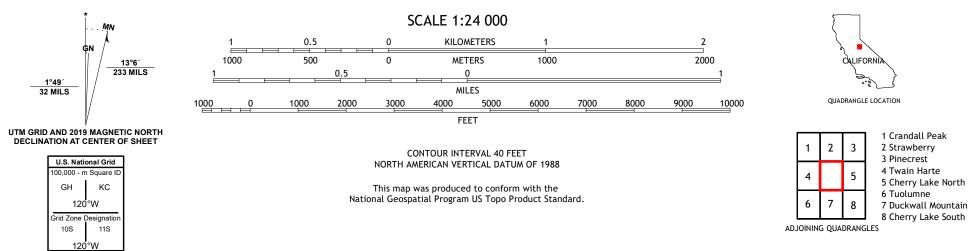
HULL CREEK QUADRANGLE CALIFORNIA - TUOLUMNE COUNTY 7.5-MINUTE SERIES





Produced by the United States Geological Survey North American Datum of 1983 (NAD83) World Geodetic System of 1984 (WGS84). Projection and 1 000-meter grid:Universal Transverse Mercator, Zone 10S\11S This map is not a legal document. Boundaries may be generalized for this map scale. Private lands within government reservations may not be shown. Obtain permission before entering private lands.

Imagery......NAIP, June 2020 - July 2020 Roads.....U.S. Census Bureau, Not Available Roads within US Forest Service Lands.......FSTopo Data with limited Forest Service updates, 2018 Names......GNIS, 1981 - 2021 Hydrography.....National Hydrography Dataset, 2002 - 2020 Contours.....Multiple sources; see metadata file 2017 - 2021 Public Land Survey System......BLM, 2020 Wetlands......BLM, 2020



ROAD CLASSIFICATION



Check with local Forest Service unit for current travel conditions and restrictions.



