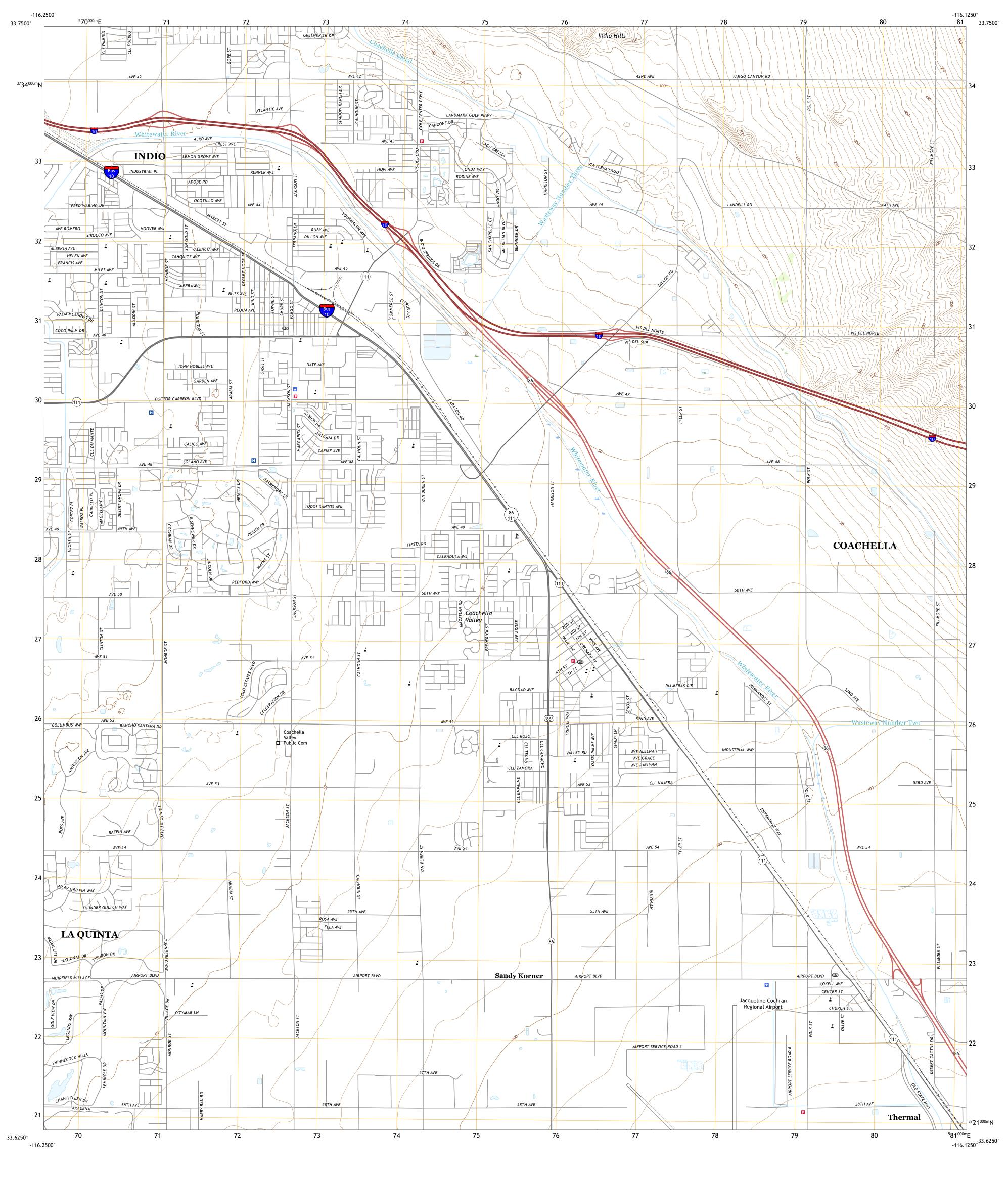



U.S. GEOLOGICAL SURVEY





North American Datum of 1983 (NAD83) World Geodetic System of 1984 (WGS84). Projection and 1 000-meter grid:Universal Transverse Mercator, Zone 11S This map is not a legal document. Boundaries may be generalized for this map scale. Private lands within government reservations may not be shown. Obtain permission before entering private lands. Imagery... Roads.... ...NAIP, April 2016 - October 2016 U.S. Census Bureau, 2016GNIS, 1981 - 2018 Names.... Hydrography..... Contours...... Boundaries..... Public Land Survey System.... Wetlands.....FWS Natio

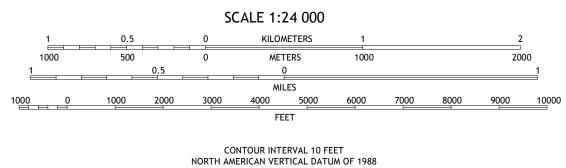
National

Wetlands

Produced by the United States Geological Survey

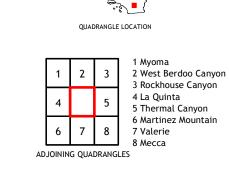


Grid Zone Designati 11S



This map was produced to conform with the National Geospatial Program US Topo Product Standard, 2011.

A metadata file associated with this product is draft version 0.6.18



ROAD CLASSIFICATION

US Route

4WD

Secondary Hwy

Interstate Route

Ramp