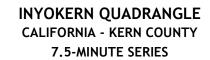
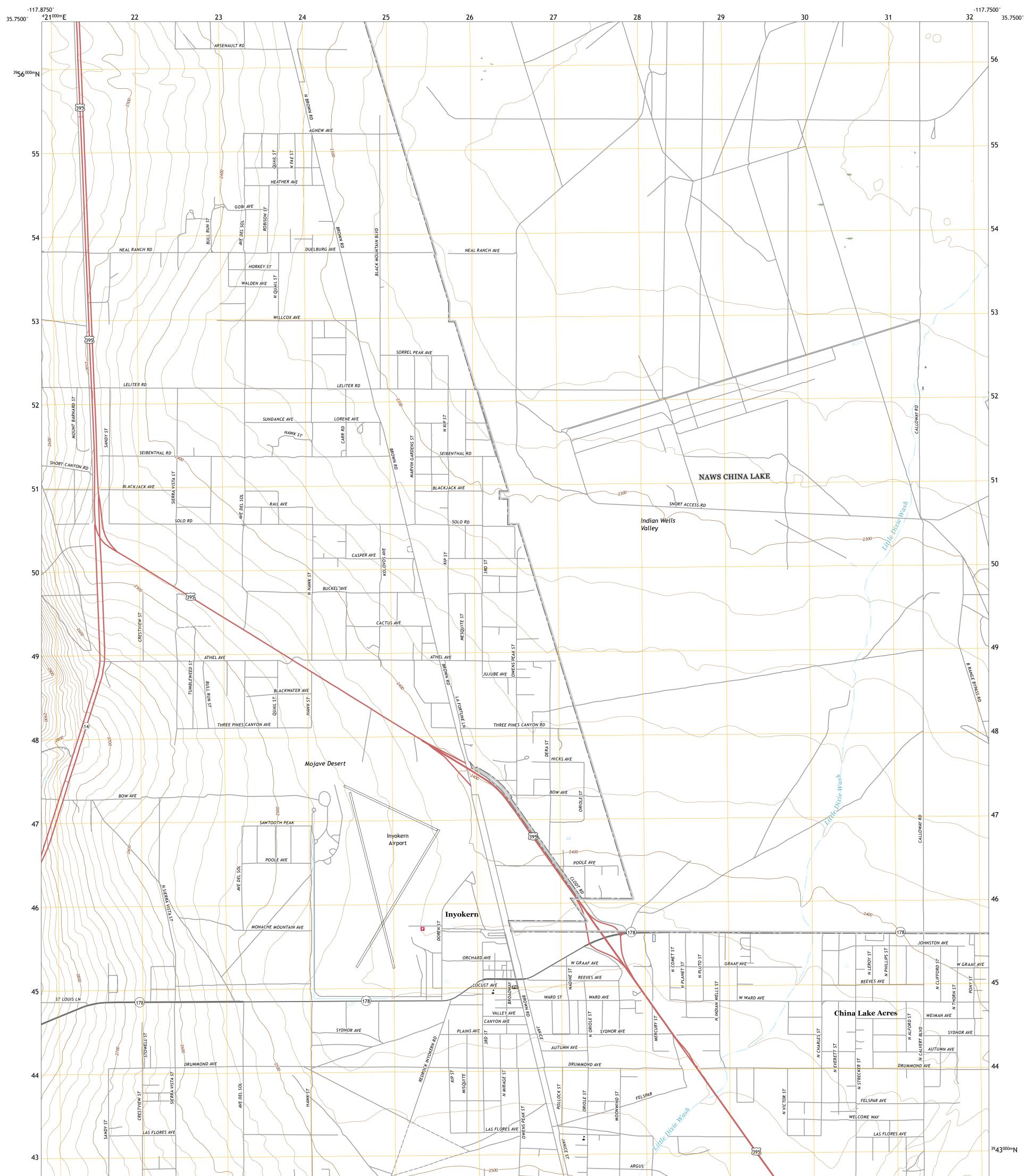


U.S. DEPARTMENT OF THE INTERIOR U.S. GEOLOGICAL SURVEY









Produced by the United States Geological Survey North American Datum of 1983 (NAD83) World Geodetic System of 1984 (WGS84). Projection and 1 000-meter grid:Universal Transverse Mercator, Zone 11S This map is not a legal document. Boundaries may be generalized for this map scale. Private lands within government reservations may not be shown. Obtain permission before entering private lands.

......NAIP, July 2016 - October 2016 U.S. Census Bureau, 2016GNIS, 1999 - 2018 Imagery... Roads..... Names....

 Mainles.......GNIS, 1999 - 2018

 Hydrography......GNIS, 1999 - 2018

 Contours.....National Hydrography Dataset, 2001 - 2018

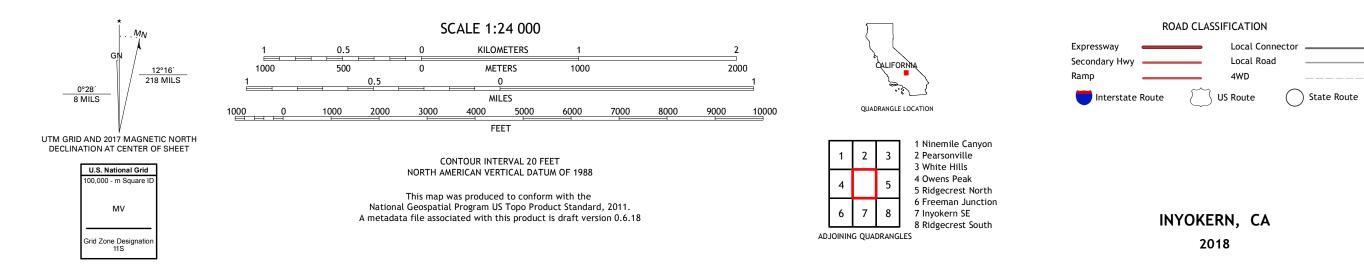
 Contours......National Elevation Dataset, 2006 - 2007

 Boundaries......Multiple sources; see metadata file 2016 - 2017

 Public Land Survey System.......BLM, 2018

 Wetlands......FWS
 National Wetlands

 Inventory
 2012



NSN. 7643016356658 NGA REF NO. US GS X 24 K 21980